

ASX ANNOUNCEMENT

27th May 2014

EXPLORATION UPDATE Broughton Creek Project

Orion Metals Limited (ASX:ORM), rare earth element (REE) and gold explorer, is pleased to provide this exploration update.

Brockman-Hastings Cummings Range Milo Top Camp Killi Killi Hills Nolans Bore Nolans Bore Nolans Bore Nolans Bore Orion Metals Project Rare Earth Project / Deposit No. T. Milo Top Camp Broughton Creek Old. N.S.W. Adelaids N.S.W. Adelaids N.S.W. Nolans Bore N.S.W. Adelaids Nolans Bore Nolans Bore N.S.W. Adelaids Nolans Bore N.S.W. Adelaids Nolans Bore N.S.W. Adelaids Nolans Bore Orion Metals Project Rare Earth Project / Deposit

HIGHLIGHTS

- Reconaissance ground exploration has commenced.
- Desktop review of Orion's tenement package complete, identified additional areas for exploration opportunity.
- Foundation comprehensive digital database and file structure established.

On-ground field work has commenced on Orion Metals Limited's Queensland REE, gold, and base metal Project, Broughton Creek. Broughton Creek Project area is situated within the highly prospective Mt Isa – Cloncurry region (Figure 1).

The Broughton Creek Project is subject to management under the terms of a "Farm-in and Joint Venture Agreement" with Broughton Minerals Pty Ltd (registered tenement holder and beneficial owner of the tenement package).

Following assessment of the September 2013 Broughton Creek Project RC drill program, targetting REE and U mineralisation across EPM16209 (ASX: ORM 29th November 2013), and recommendations from a recent internal Orion Metals Limited desktop prospectivity review, a reconaissance regional sampling program has been initiated.

The regional sample program is a stream sediment type, which broadly covers the entire tenement package.



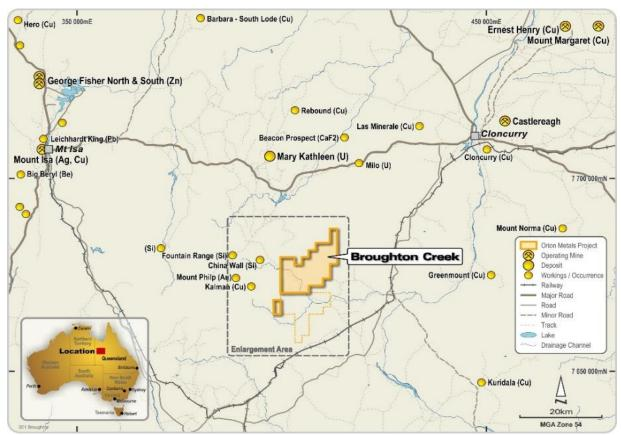


Figure 1: Broughton Creek Project location plan.

The proposed sample density is approximately one sample per square kilometre. Raw Sample details are currently being digitally assembled and results for this program is expected in four weeks. Full details of the program and results is expected to be ASX released June 2014.

The tenement package comprises three tenements (EPM 16209, EPM 17143, and EPM 19011) and one under application (EPMA 18075) which is due to be granted. With the grant of EPMA 18075, the Project area will grow from 126 sq km to over 200 sq km's.

Mt Surprise Project - Update

The Fulford Creek Project, Black Springs Creek Project, Dickson Creek Project, and Bonnor Creek Project, all located within the Mt Surprise region of NE Queensland with their own unique project status, and all part of the Orion Metals Limited tenement package, have been amalgamated into one new project – the Mt Surprise Project.

There are no status changes to the overall tenement package, but this necessary rationalisation provides clarity in management and reference to the respective tenure. For a complete list of tenements, refer Table 1, and tenement locations, Figure 3.



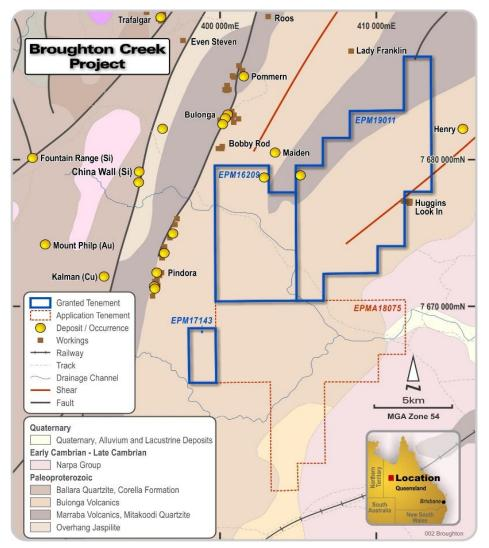


Figure 2: Broughton
Creek Project tenement
location, with regional
geology and local
mineral deposits

Other Developments

A new experienced technical geological and logistics team has been assembled to lead Orion Metals Limited's exploration initiatives this year. This team will be rotated through all Project areas this field season, targetting high priority anomalies and generating additional new targets.

The digital upgrade of Orion Metals Limited exploration data systems is complete, with only ongoing document and file management to be finalised.

The Azeva.XDB Data Management System provided by Geobase Australia Pty Ltd has provided Orion Metals Limited with a benchmark database facility. AS part of this process, all available legacy exploration data and GIS data has been collated for all Projects. This process has proven to be a huge asset for technical Project work and has allowed effective target generation to be undertaken.



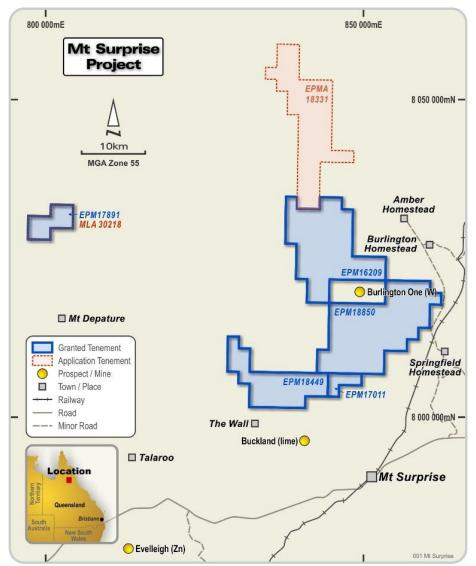


Figure 3: Mt Surprise Project tenement Icoation

The brand new Orion Metals Limited server, with VPN remote access, is now fully functional enabling staff accessibility to technical data anywhere around Australia; from various cities and towns, to remote bush camp sites that have internet coverage.

About Orion Metals

Orion Metals Limited (ASX:ORM) is a Rare Earth Element(REE) and Gold explorer with exploration projects in the highly prospective metal provinces of the Tanami Desert of Western Australia, the former uranium mining district of Mary Kathleen in Northwest Queensland, and Mt Surprise, in NE Queensland.

For Further Information

Please contact: Bill Lyne – Company Secretary

Phone - 0418 874 175

Email - blyne@orionmetals.com.au



Competent Person Declaration.

The information in this report that relates to Exploration Results or Mineral Resources is based on information compiled by Mr Peter Brookes, a full-time employee of Orion Metals Limited, who is a member of the Australian Institute of Geoscientists. Mr Brookes has sufficient experience which is relevant to the style of mineralisation and type of deposit under consideration and to the activity which he is undertaking to qualify as a Competent Person as defined in the 2012 Edition of the "Australasian Code for Reporting of Exploration Results, Mineral Resources and Ore Reserves". Mr Brookes consents to the inclusion in the report of the matters based on his information in the form and context in which it appears

Table 1: Orion Metals Limited current tenement listing

CURRENT ORM TENEMENT LIST at 24th May 2014							
Tenement ID	Location	Registered Holder	Status	Granted Date	Expiry Date	Area (Sub- blocks)	Minimum Expend
KILLI KILL	I HILLS PROJECT						
E80/4029	Tanami Region, WA	RRI * 100%	Granted	16/04/2009	15/04/2014+	10	\$30,000
E80/4197	Tanami Region, WA	RRI * 100%	Granted	15/10/2009	14/10/2014	3	\$20,000
E80/4556	Tanami Region, WA	RRI * 100%	Granted	6/03/2013	5/03/2018	22	\$22,000
E80/4558	Tanami Region, WA	RRI * 100%	Granted	13/12/2012	12/12/2017	5	\$15,000
E80/4559	Tanami Region, WA	RRI * 100%	Granted	13/12/2012	12/12/2017	7	\$20,000
E80/4596	Tanami Region, WA	RRI * 100%	Granted	13/12/2012	12/12/2017	113	\$113,000
E80/4869	Tanami Region, WA	RRI * 100%	Application			61	N/A
MT SURPRISE PROJECT							
EPMA 18331	Mt Surprise Area, Qld	ORM 100%	Application			42	N/A
EPM 18850	Mt Surprise Area, Qld	ORM 100%	Granted	21/10/2013	20/10/2018	100	\$50,000
EPM 18449	Mt Surprise Area, Qld	ORM 100%	Granted	14/05/2013	13/05/2018	25	\$50,000
	рс., ц.	J. W. Withers **		_ ,,,	15/06/2011		700,000
EPM 17011	Mt Surprise Area, Qld	100%	Granted	16/06/2008	Renewal lodged	4	\$35,000
_	, , ,	J. W. Withers **		.,,			,,
EPM 17891	Mt Surprise Area, Qld	100%	Granted	23/07/2013	22/07/2018	8	\$2,500
2 1.031	····c bai pribe / irea / Qia	J. W. Withers **	G. a.i.ea	20/01/2013	22/0//2010		\$2,500
MLA 30218	Mt Surprise Area, Qld	100%	Application			32.5	N/A
	TON CK PROJECT		- фризански			JE.	
		Broughton					
EPM 16209	SW of Cloncurry, Qld.	Minerals Pty Ltd	Granted	27/03/2008	26/03/2016	14	\$200,000
	3vv or cionicarry, Qia.	100%	Granteu	27/03/2008	20/03/2010	14	\$200,000
		Broughton					
EPM 17143	SW of Clancura, Old	Minerals Pty Ltd	Granted	17/12/2000	16/12/2015	2	\$50,000
	SW of Cloncurry, Qld.	100%	Granted	17/12/2009	16/12/2015	2	\$30,000
		Broughton					
EPM 19011	SW of Cloncurry, Qld.	-	Granted	28/06/2012	27/06/2015	26	\$30,000
		Minerals Pty Ltd					
		100% CNW Pty Ltd					
EPMA18075	SW of Cloncurry, Qld.	100%	Application			27	N/A
Tenement	Location	Registered	Chahua	Granted	Expiry	Area	Minimum
ID	Location	Holder	Status	Date	Date	(Hectares)	Expend
TOP C	AMP PROJECT						
ML 2764	SSW of Cloncurry	ORM 100%	Granted	19/01/1989	31/01/2015	103	N/A
ML 2785	SSW of Cloncurry	ORM 100%	Granted	6/02/1992	28/02/2017	129.2	N/A
	SSW of Cloncurry	ORM 100%	Granted	15/02/1990	28/02/2016	70	N/A
MI 2786		O11171 100/0	- anticu	10,02,100	20,02,2010	, , ,	1 11/7
ML 2786 ML 2792	SSW of Cloncurry	ORM 100%	Granted	6/02/1992	28/02/2017	103.5	N/A