

## Quarterly Report – 30<sup>th</sup> September 2015

#### **HIGHLIGHTS**

#### Peru - Copper-Gold

- Access preparations commenced at Lana in late September with drilling of the large gravity target now expected to commence October-November 2015.
- Amended drilling plans including extra drill-holes and two additional prospects were submitted to Government for the Cardonal and Puite-Colorada Joint Ventures.
- First Option payment (US\$120,000) for the Cardonal Joint Venture received.
- Site visits with potential joint venture parties were completed at the Chololo porphyry copper prospect discussions are ongoing with several parties.
- ☐ Mapping at the Cerro de Fierro prospect has identified further copper and gold mineralisation confirming the areas prospectivity.

#### Australia - Nickel-Copper

- Road-side aircore drilling across selected magnetic targets (mafic-ultramafic intrusions?) in the Gibson Soak area now planned to commence in November 2015.
- Application submitted under the 'Western Australian Exploration Incentive Scheme (EIS)' for funding assistance (\$150K) to drill targets at Balladonia results will be announced at the end of November.

#### West Africa - Gold

- □ Initial RC drill programme (189holes/28,417m) under the Banfora Gold Joint Venture now completed. Narrow (1-3m) intersections of anomalous gold (0.4-9.0g/t Au) reported from wide-spaced Reverse Circulation (RC) drill sections.
- □ Further gold auger anomalies outlined at Lagnin and Tiefora with several samples reporting >1g/t gold. Approximately 25,000 auger holes have now been completed under the JV.
- A Joint Venture report on RC and auger results is expected by the end of November.

#### Corporate

\$1.75M cash at the end of the Quarter, putting AusQuest in a strong position to complete its planned exploration programmes for 2015 and beyond.

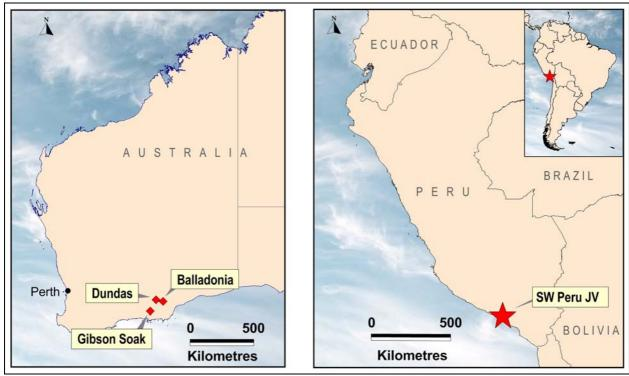


Figure 1: Project Locations – Australia and Peru

#### **OVERVIEW**

AusQuest continued to make good progress with its emerging portfolio of porphyry copper-gold targets in Peru but awaits final clearance and improved ground conditions to commence drilling of its nickel-copper targets in the Fraser Range province in WA (Figure 1).

In **Peru**, access preparations for diamond drilling at the Lana prospect commenced with drilling under the Joint Venture Agreement with Southern Peru Copper Corporation Sucurs del Peru ("Southern") expected to start around the end of October. This represents the first of several large porphyry copper-gold prospects which are scheduled to be drill tested by our joint venture partners over the next 12 months.

Elsewhere, field work continued to identify further porphyry copper and/or IOCG targets for drill permitting and possible joint venture discussions. Site visits by interested parties were completed at Chololo to progress possible joint venture discussions over the coming months.

In the Fraser Range region of WA, drilling at both the Balladonia and Gibson Soak projects has been delayed by either access approvals and/or poor (wet) ground conditions. An application for funding assistance under the Governments 'Cofunded Drilling Initiative' was submitted for Balladonia programme which successful, would mean target drilling could start in January 2016.

In **West Africa**, the Company's joint venture partner, Burkinor SARL, advised that the RC drilling and regional auger sampling programmes for 2015 have been completed and a full assessment of results is underway. A total of 189 RC drill-holes for 28,417m and ~25,000 auger holes were completed.

Burkinor, a wholly-owned subsidiary of TSX-listed SEMAFO Inc., can earn up to 80% equity in the Banfora projects by spending a total of US\$7.5 million over a three-year period.

#### **PERU COPPER-GOLD JV PROJECTS** (100% AQD, JV partners earning to 70%)

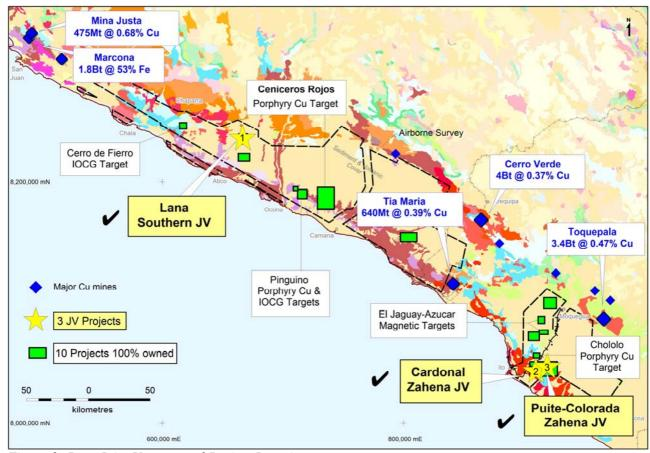


Figure 2: Peru Joint Venture and Project Locations

During the Quarter, final Government approval for access and drilling at the **Lana prospect**, the first of several large porphyry copper-gold prospects scheduled to be drill tested over the next 12 months, was received and access preparations initiated. Diamond drilling is expected to commence around the end of October.

The Lana Prospect is located approximately 30km from the coastal town of Atico in the south of Peru (*Figure 2*) and covers a large (~20km²) discrete gravity anomaly (8 milligals), located close to the intersection of major structures interpreted from the Company's aeromagnetic and gravity data.

The gravity target is offset from the deeper (~400m) magnetic response and parallels the strike of the underlying structures, indicating potential for possible buried iron-oxide copper-gold (IOCG) and/or porphyry copper-style mineralisation beneath the sediment cover (*Figure 3*).

Under the Lana Joint Venture Agreement, Southern is required to:

- complete a minimum 5000m of diamond drilling or spend not less than US\$1.0 million before the first anniversary of the registration date of the agreement (April 9<sup>th</sup> 2016); and
- complete a further 15,000m of drilling and make staged cash payments to AusQuest totalling a further US\$2.925 million over the next 3-year period in order to earn a 70% interest in the project.

Amended drill programs were submitted to Government for the **Puite-Colorada** and **Cardonal** Joint Ventures and community consultations undertaken. Final permitting for drilling is now expected to be completed later this year with drill access preparations for both areas to commence shortly thereafter.

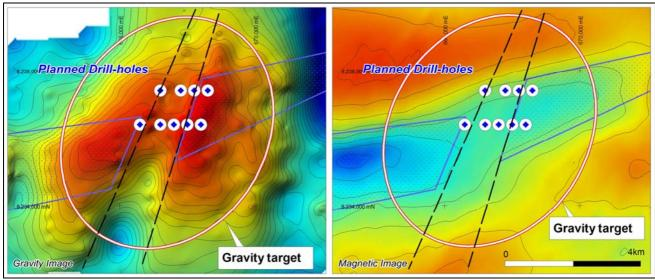


Figure 3: Lana Prospect: Gravity Target showing planned drill-holes

The amended drill programs increased the number of possible drill-holes from a total of 24 to 40, changed the drilling method from Reverse Circulation (RC) to diamond, increased the hole depth from 300m to ~500m, and increased porphyry copper targets to be tested from two to four.

The program also includes drilling (up to 15 holes) at the recently identified **Ventana** prospect where strong indications of porphyry copper mineralisation are evident over several kilometres in length within road cuttings recently excavated on the property (*Figure 4*).

The initial **Option payment** of US\$120,000 from Compania Minera Zahena SAC ("Zahena") under the terms of the Extended Cardonal Joint Venture Agreement was received in October 2015. The first Option payment (US\$70,000) for the Puite-Colorada Joint Venture is due at the end of December 2015.

The combined value of joint venture agreements in Peru is now up to US\$28 million (~A\$37 million), including staged option payments to AusQuest over four year periods (totalling ~A\$13 million) and inground exploration (drilling) expenditure totalling an estimated A\$24 million.

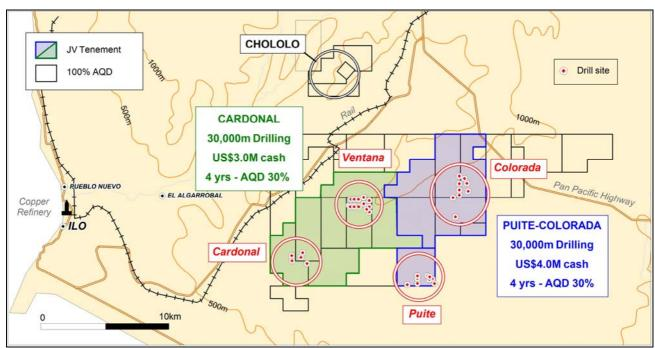


Figure 4: Location of Drilling Prospects near Ilo in the south of Peru.

## PERU COPPER-GOLD PROJECTS (100% AQD)

Over the past four years, AusQuest has assembled a large portfolio of copper-gold prospects along the southern coastal belt of Peru in South America with targets identified for drilling as possible porphyry copper and/or iron-oxide copper-gold targets (IOCG) targets with the size potential to be of significance to AusOuest (Figure 2). Peru is one of the world's most prominent international destinations for exploration and is considered to be a prime location for world-class exploration opportunities.

During the Quarter, a report on the **Chololo** porphyry copper prospect was prepared with up to fifteen sites recommended for drilling.

A data base for the prospect was provided under confidentiality to parties interested in a possible joint venture, and site visits organised. Discussions with several parties are ongoing.

The is Chololo located prospect approximately 20km north-east of the port of close to power and transport infrastructure. The prospect is at least 3km<sup>2</sup> in size and occurs along the Chololo Fault immediately north-east of the Ilo Este porphyry copper prospect. Anomalous copper, molybdenum, +/- gold in soils associated with variably altered dioritic intrusive rocks, supports the concept of a mineralised buried porphyry in the area.

Detailed mapping and sampling was initiated over the **Cerro de Fierro** prospect located ~30km from the town of Chala in the north of the Company's area of interest. The prospect was originally identified from aeromagnetic data as a potential iron-oxide copper-gold (IOCG) target, several km<sup>2</sup> in size.

Previous work had located copper mineralisation in the area but failed to identify the cause of the discrete magnetic response and any relationship between copper mineralisation and magnetics.

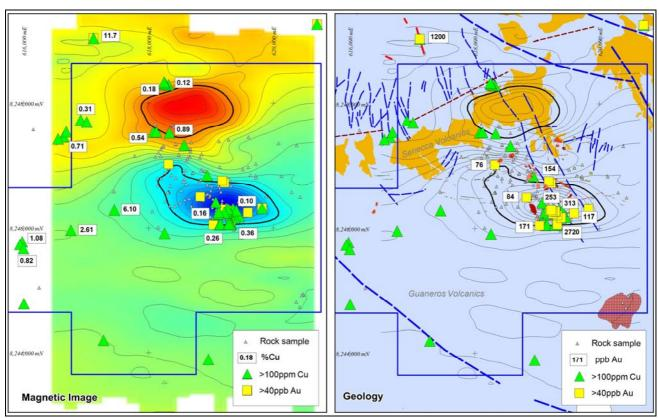


Figure 5: Cerro de Fierro Prospect showing geology and anomalous copper-gold values

Current mapping and sampling has located further copper and gold mineralisation associated with calcite veins, skarns and fractures within the andesitic volcanics that cover much of the area (*Figure 5*). The volcanics are non-magnetic suggesting the source of the magnetic response could be associated with mineralisation hidden beneath the volcanics.

A total of 122 rock samples have so far been collected as part of the current mapping and sampling programme. Numerous copper values in excess of 100ppm Cu were reported ranging up to a maximum value of 6.1% Cu. Anomalous gold values (>40ppb Au) were less prevalent but did range up to a maximum 2.72g/t Au close to the magnetic target.

Mapping and sampling is continuing and is expected to be completed by the end of 2015 at which time drill permitting and potential joint venture will be considered.

Follow-up of ground magnetic targets within the eastern Pampa de Las Pulgas concessions located magnetite within a discrete microdiorite intrusion containing elevated copper values (>100ppmCu). The significance of this occurrence is yet to be determined. It occurs in a region of complex structure adjacent to the Colorada prospect which will be drill tested under the Puite-Colorada joint venture.

The Company continues to be encouraged by its Peruvian projects, and plans to continue evaluating its extensive portfolio of large porphyry copper and/or IOCG targets with a view to advancing prospects to the drilling stage as soon as possible.

#### AUSTRALIA – FRASER RANGE PROJECTS (Nickel, Copper)

AusQuest controls approximately 2,900km² of title within the Fraser Range Province of WA, which hosts the Nova-Bollinger nickel-copper deposit discovered by Sirius Resources and the Tropicana gold mine, commissioned recently by Anglo Gold (Figure 6). The region is the focus of high levels of exploration activity by a range of companies and is considered to be one of the country's premier locations for exploration.

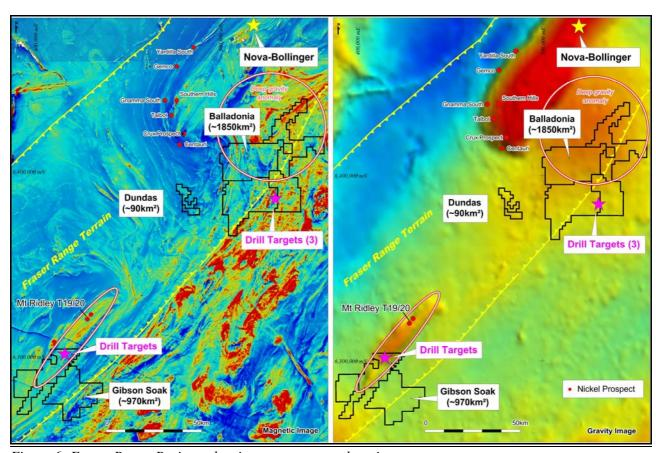


Figure 6: Fraser Range Projects showing current target locations.

#### Balladonia Ni-Cu Project (100% AQD)

The Balladonia Project is located ~50km south of the Nova–Bollinger nickel-copper deposit. It consists of four Exploration Licences covering an area of ~1,850km², within a structurally complex region of the Fraser Range Terrain centred above the southern margin of a deep regional gravity anomaly (~30 milligals) which is thought to reflect buried mafic/ultramafic rocks similar to those that may be related to the formation of the Nova deposit. Most of the tenements lie within the Dundas Nature Reserve.

During the Quarter, the Flora Survey report was received and results incorporated into the Conservation Management Plan (CMP) for the Dundas Nature Reserve in order to finalise access approval for drilling of the Boorara, Gardner and Canterbury EM targets.

An application was also submitted under the 'Western Australian Exploration Incentive Scheme (EIS)' for funding assistance which if successful, would mean a contribution from the DMP of up to \$150,000 (maximum)

towards the cost of the drilling programme. Results of this application will be known by the end of November with drilling under the scheme able to commence in January 2016.

The EM anomalies are considered high priority targets as they appear to have a close association with interpreted cross-cutting mafic intrusions which are considered the preferred host rocks for nickel-copper sulphides within mafic-hosted systems.

The Company now plans to commence drilling operations in early 2016 when results of the EIS application are known.

#### Gibson Soak Ni-Cu Project (100% AQD)

The Gibson Soak Project is located ~30km north of the port of Esperance, within the broader Fraser Range terrain. The tenements cover an area of ~960km², centred on a regional north-east trending gravity high with similarities to the Fraser Range Complex and cover major north-east trending structures thought to host maficultramafic intrusions prospective for nickel sulphides.

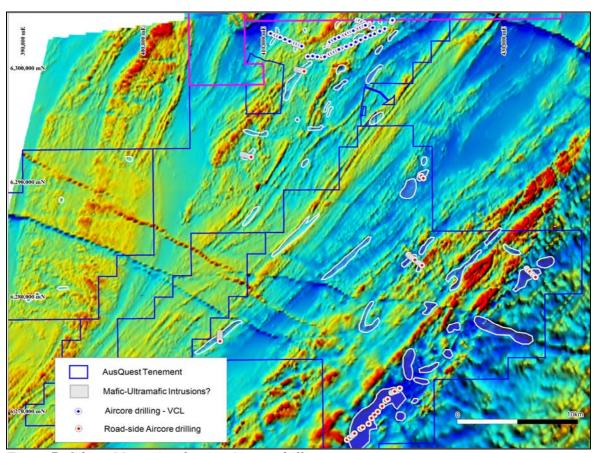


Figure 7: Gibson Magnetics showing Aircore drilling targets

During the Quarter, meetings with the Esperance shire and landowners in the areas of interest cleared the way for shallow aircore drilling along road-side verges in order to determine the prospectivity of targets identified from the aeromagnetic data. Magnetic lows similar in nature to those reflecting potential nickel host rocks elsewhere along the Fraser Range (Crux, Plato, Mt Ridley) will be targeted by this programme.

Approximately 9 magnetic targets are planned to be drill tested along road verges and a further 7 targets tested within vacant crown land (VCL) that adjoins the Mt Ridley tenement where their initial drill results confirmed prospective host rocks beneath magnetic lows.

The Company has delayed commencing drill operations until ground conditions improve, with steady rainfall in the area making access difficult along many of the road verges. It is expected that drilling will now commence in November.

#### **Dundas Ni-Cu Project** (100% AQD)

The Dundas Project is located ~100km east-southeast of Norseman (WA), and ~80km south-west of the Nova-Bollinger nickel-copper discovery (Sirius Resources). The remaining tenements cover an area of ~90km² within a structurally complex region bordering the south-west margin of the main Fraser Range Complex which hosts the Nova discovery.

During the Quarter, the Flora Survey report was received and results incorporated into the Conservation Management Plan (CMP) for the Dundas Nature Reserve in order to finalise access approval for the drilling programme. A final decision on drilling will be made once access conditions are advised.

#### GOLD - WEST AFRICA

Comoe Project (AQD 100%, Ressources Burkinor SARL earning to 80%)

The Comoe Project is located near the town of Banfora in south-west Burkina Faso, West Africa, within an extensive greenstone belt. The area is relatively unexplored except for extensive historical surface sampling programs and widespread artisanal gold workings along the belt. AusQuest controls approximately 1,150km² of title within the Belt, which is now under a Farm-In and Joint Ressources Venture Agreement with Burkinor SARL, a wholly-owned subsidiary of TSX-listed SEMAFO Inc. Burkinor has the right to earn up to an 80% interest in all the Banfora permits by spending a total of US\$7.5 million over a three-year period. Burkinor are the operators of the JV.

During the Quarter, Ressources Burkinor SARL reported that the initial Reverse Circulation (RC) drilling programme for 2015 had been completed for a total of 189 drill-holes and 28,417 metres. A total of 19 reconnaissance drill traverses were completed as an initial test of 7 prospects, using drill-holes 60m apart, inclined at ~50° and drilled to ~150m depth.

Narrow intersections (1m to 3m) of anomalous gold (0.4 up to 9.0g/t Au) have been reported from this program and will be the subject of a detailed assessment and reporting by Burkinor over the coming months.

Grid based (400m x 25m) auger drilling for 2015 was also completed for a total of 13982 holes/116223m providing a first pass test of some 10 prospects. Results from the quarter included a number of >1g/t Au assays from within both the Finkere and Tiefora tenements, which have been recommended for further follow-up.

At the end of September 2015, it is estimated that Burkinor will have spent in excess of the US\$4.5 million required to earn their 65% interest in the joint venture tenements. Formal notification of joint venture expenditure is pending completion of a report on the extensive data sets that have been acquired under the joint venture. Burkinor is

required to spend a total of US\$7.5 million to earn an 80% equity in the project.

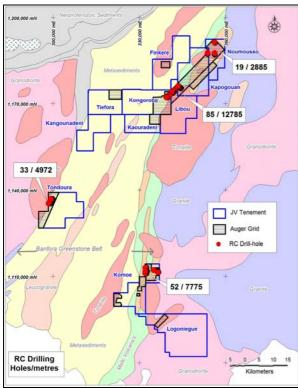


Figure 8: Banfora JV Prospects showing areas of drilling

#### **BUSINESS DEVELOPMENT**

AusQuest continues to look for opportunities both within Australia and offshore to add value to the Company, especially in areas of immediate interest. New nickel and zinc exploration opportunities have been identified in WA and are currently under tenement application.

#### **CORPORATE**

The Company's cash position at the end of June is approximately \$1.75 million, putting it in a good financial position to complete planned exploration programmes.

## **KEY ACTIVITIES – DECEMBER 2015 QUARTER**

The following activities are planned for the December 2015 Quarter:

- Balladonia (Ni-Cu) Drill preparation pending results of EIS application;
- Gibson Soak (Ni-Cu) Aircore drilling of magnetic targets to test for Ni potential;
- Peru (Cu-Au) JV negotiations over Chololo porphyry Cu prospect;
- Peru (Cu-Au) Commencement of access and drill operations within JV properties;
- Peru (Cu-Au) Advance Cerro de Fierro to drill status and JV discussions; and
- Comoe (Au) Monitor results from Burkinor JV program.

Graeme Drew Managing Director

#### COMPETENT PERSON'S STATEMENT

The details contained in this report that pertain to exploration results are based upon information compiled by Mr Graeme Drew, a full-time employee of AusQuest Limited. Mr Drew is a Fellow of the Australasian Institute of Mining and Metallurgy (AUSIMM) and has sufficient experience in the activity which he is undertaking to qualify as a Competent Person as defined in the December 2012 edition of the "Australasian Code for Reporting of Exploration Results, Mineral Resources and Ore Reserves" (JORC Code). Mr Drew consents to the inclusion in the report of the matters based upon his information in the form and context in which it appears. The information presented in this report in relation to the Ceniceros Rojos and Dundas Projects is extracted from the ASX announcements dated 25 June and 20 July 2014 titled 'AusQuest Receives First Peru Drill Approval' and 'Fraser Range New Exploration Targets' respectively. The Competent Person responsible for that announcement is Mr. Graeme Drew. The report is stored on the ASX website under ASX- AQD, and on the Company's website at <a href="https://www.ausquest.com.au">www.ausquest.com.au</a>. AusQuest confirms that it is not aware of any new information or data that materially affects the information included in that announcement.

#### FORWARD LOOKING STATEMENT

This report contains forward looking statements concerning the projects owned by AusQuest Limited. Statements concerning mining reserves and resources may also be deemed to be forward looking statements in that they involve estimates based on specific assumptions. Forward-looking statements are not statements of historical fact and actual events and results may differ materially from those described in the forward looking statements as a result of a variety of risks, uncertainties and other factors. Forward looking statements are based on management's beliefs, opinions and estimates as of the dates the forward looking statements are made and no obligation is assumed to update forward looking statements if these beliefs, opinions and estimates should change or to reflect other future developments.

### JORC Code, 2012 Edition - Table 1 AusQuest Rock-Chip Sampling Cerro de Fierro

### **Section 1 Sampling Techniques and Data**

(Criteria in this section apply to all succeeding sections.)

Criteria	JORC Code explanation	Commentary
Sampling techniques	<ul> <li>Nature and quality of sampling (eg cut channels, random chips, or specific specialised industry standard measurement tools appropriate to the minerals under investigation, such as down hole gamma sondes, or handheld XRF instruments, etc). These examples should not be taken as limiting the broad meaning of sampling.</li> <li>Include reference to measures taken to ensure sample representivity and the appropriate calibration of any measurement tools or systems used.</li> <li>Aspects of the determination of mineralisation that are Material to the Public Report.</li> <li>In cases where 'industry standard' work has been done this would be relatively simple (eg 'reverse circulation drilling was used to obtain 1 m samples from which 3 kg was pulverised to produce a 30 g charge for fire assay'). In other cases more explanation may be required, such as where there is coarse gold that has inherent sampling problems. Unusual commodities or mineralisation types (eg submarine nodules) may warrant disclosure of detailed information.</li> </ul>	<ul> <li>Rock chip sampling comprises the collection of rocks, usually by hammering an outcrop, with samples being of variable size and quality.</li> <li>Sample locations are recorded by hand-held GPS.</li> <li>Reconnaissance sampling is not systematic, with samples of potentially mineralized rock being the main focus of the program.</li> </ul>
Drilling techniques	<ul> <li>Drill type (eg core, reverse circulation, open-hole hammer, rotary air blast, auger, Bangka, sonic, etc) and details (eg core diameter, triple or standard tube, depth of diamond tails, face-sampling bit or other type, whether core is oriented and if so, by what method, etc).</li> </ul>	<ul> <li>Not applicable – surface sampling only</li> </ul>
Drill sample recovery	<ul> <li>Method of recording and assessing core and chip sample recoveries and results assessed.</li> <li>Measures taken to maximise sample recovery and ensure representative nature of the samples.</li> <li>Whether a relationship exists between sample recovery and grade and whether sample bias may have occurred due to preferential loss/gain of fine/coarse material.</li> </ul>	
Logging	<ul> <li>Whether core and chip samples have been geologically and geotechnically logged to a level of detail to support appropriate Mineral Resource estimation, mining studies and metallurgical studies.</li> <li>Whether logging is qualitative or quantitative in nature. Core (or costean, channel, etc) photography.</li> <li>The total length and percentage of the relevant intersections logged.</li> </ul>	Not applicable – reconnaissance surface sampling only

Criteria	JORC Code explanation	Commentary
Sub-sampling techniques and sample preparation	<ul> <li>If core, whether cut or sawn and whether quarter, half or all core taken.</li> <li>If non-core, whether riffled, tube sampled, rotary split, etc and whether sampled wet or dry.</li> <li>For all sample types, the nature, quality and appropriateness of the sample preparation technique.</li> <li>Quality control procedures adopted for all sub-sampling stages to maximise representivity of samples.</li> <li>Measures taken to ensure that the sampling is representative of the in situ material collected, including for instance results for field duplicate/second-half sampling.</li> <li>Whether sample sizes are appropriate to the grain size of the material being sampled.</li> </ul>	<ul> <li>No sub-sampling of rock-chip samples was undertaken</li> <li>Approximately 2 kg of rock was collected from each site sampled which is regarded as representative of the outcrop being sampled</li> <li>Mineralised and altered rocks were the target of this program.</li> </ul>
Quality of assay data and laboratory tests	<ul> <li>The nature, quality and appropriateness of the assaying and laboratory procedures used and whether the technique is considered partial or total.</li> <li>For geophysical tools, spectrometers, handheld XRF instruments, etc, the parameters used in determining the analysis including instrument make and model, reading times, calibrations factors applied and their derivation, etc.</li> <li>Nature of quality control procedures adopted (eg standards, blanks, duplicates, external laboratory checks) and whether acceptable levels of accuracy (ie lack of bias) and precision have been established.</li> </ul>	<ul> <li>Rock chip samples are crushed and pulverized to 85% minus 75 microns, then a representative subsample is collected for digestion using a 4 acid digest, followed by analysis by ICP-MS and/or AES. Gold are assayed by 30 g fire assay with AAS finish.</li> <li>In laboratory QAQC data is reviewed for all assay jobs. Blanks and standards are included with all sample batches.</li> </ul>
Verification of sampling and assaying	<ul> <li>The verification of significant intersections by either independent or alternative company personnel.</li> <li>The use of twinned holes.</li> <li>Documentation of primary data, data entry procedures, data verification, data storage (physical and electronic) protocols.</li> <li>Discuss any adjustment to assay data.</li> </ul>	<ul> <li>Rock-chip sampling is compiled into Excel spreadsheets for merging with assay data when it becomes available.</li> <li>Digital data is regularly backed-up on the company's servers.</li> </ul>
Location of data points	<ul> <li>Accuracy and quality of surveys used to locate drill holes (collar and down-hole surveys), trenches, mine workings and other locations used in Mineral Resource estimation.</li> <li>Specification of the grid system used.</li> <li>Quality and adequacy of topographic control.</li> </ul>	<ul> <li>Sample locations are recorded using GPS to within 5 metres accuracy.</li> <li>The grid projection used is PSAD 56 Zone 18S</li> <li>Topographic control is obtained from GPS readings or topographic maps and is considered adequate for current needs</li> </ul>
Data spacing and distribution	<ul> <li>Data spacing for reporting of Exploration Results.</li> <li>Whether the data spacing and distribution is sufficient to establish the degree of geological and grade continuity appropriate for the Mineral Resource and Ore Reserve estimation procedure(s) and classifications applied.</li> <li>Whether sample compositing has been applied.</li> </ul>	<ul> <li>Rock chip sampling is irregular and based on availability of suitable outcrop.</li> </ul>

Criteria	JORC Code explanation	Commentary
Orientation of data in relation to geological structure	<ul> <li>Whether the orientation of sampling achieves unbiased sampling of possible structures and the extent to which this is known, considering the deposit type.</li> <li>If the relationship between the drilling orientation and the orientation of key mineralised structures is considered to have introduced a sampling bias, this should be assessed and reported if material.</li> </ul>	Not applicable to reconnaissance rock chip sampling
Sample security	The measures taken to ensure sample security.	<ul> <li>Samples are securely tied/sealed in the field, followed by packing into larger sealed plastic bags for transport to the laboratory.</li> </ul>
Audits or reviews	The results of any audits or reviews of sampling techniques and data.	<ul> <li>No audits or reviews have been carried out on the sampling to date.</li> </ul>

### **Section 2 Reporting of Exploration Results**

(Criteria listed in the preceding section also apply to this section.)

Criteria	JORC Code explanation	Commentary
Mineral tenement and land tenure status	<ul> <li>Type, reference name/number, location and ownership including agreements or material issues with third parties such as joint ventures, partnerships, overriding royalties, native title interests, historical sites, wilderness or national park and environmental settings.</li> <li>The security of the tenure held at the time of reporting along with any known impediments to obtaining a licence to operate in the area.</li> </ul>	<ul> <li>The Cerro de Fierro project is located approximately 30 km east of the town of Chala in the south of Peru.</li> <li>The Cerro de Fierro project comprises 3 granted mineral concessions.</li> <li>The tenements are held by Questdor which is a 100% subsidiary of AusQuest Limited.</li> <li>There are no major heritage issues to prevent access to the tenements during surface exploration activities. Permits to drill are required including environmental, water and land access involving community consultations.</li> </ul>
Exploration done by other parties	Acknowledgment and appraisal of exploration by other parties.	No public reporting of exploration data is required in Peru.
Geology	Deposit type, geological setting and style of mineralisation.	The deposit styles being explored for are porphyry copper and gold and IOCG, which are large scale disseminated copper (and gold) deposits found within orogenic belts that surround the Pacific Rim. These deposits are vertically extensive and areally large requiring significant drilling to evaluate.

Criteria	JORC Code explanation	Commentary
Drill hole Information	<ul> <li>A summary of all information material to the understanding of the exploration results including a tabulation of the following information for all Material drill holes:         <ul> <li>easting and northing of the drill hole collar</li> <li>elevation or RL (Reduced Level – elevation above sea level in metres) of the drill hole collar</li> <li>dip and azimuth of the hole</li> <li>down hole length and interception depth</li> <li>hole length.</li> </ul> </li> <li>If the exclusion of this information is justified on the basis that the information is not Material and this exclusion does not detract from the understanding of the report, the Competent Person should clearly explain why this is the case.</li> </ul>	Not applicable – surface sampling only
Data aggregation methods	<ul> <li>In reporting Exploration Results, weighting averaging techniques, maximum and/or minimum grade truncations (eg cutting of high grades) and cut-off grades are usually Material and should be stated.</li> <li>Where aggregate intercepts incorporate short lengths of high grade results and longer lengths of low grade results, the procedure used for such aggregation should be stated and some typical examples of such aggregations should be shown in detail.</li> <li>The assumptions used for any reporting of metal equivalent values should be clearly stated.</li> </ul>	Not applicable – surface sampling only.
Relationship between mineralisation widths and intercept lengths	<ul> <li>These relationships are particularly important in the reporting of Exploration Results.</li> <li>If the geometry of the mineralisation with respect to the drill hole angle is known, its nature should be reported.</li> <li>If it is not known and only the down hole lengths are reported, there should be a clear statement to this effect (eg 'down hole length, true width not known').</li> </ul>	Not applicable – surface sampling only
Diagrams	<ul> <li>Appropriate maps and sections (with scales) and tabulations of intercepts should be included for any significant discovery being reported These should include, but not be limited to a plan view of drill hole collar locations and appropriate sectional views.</li> </ul>	Sample locations included on plan in ASX release.
Balanced reporting	<ul> <li>Where comprehensive reporting of all Exploration Results is not practicable, representative reporting of both low and high grades and/or widths should be practiced to avoid misleading reporting of Exploration Results.</li> </ul>	<ul> <li>Assay ranges and highlights provided in ASX release.</li> </ul>
Other substantive exploration data	<ul> <li>Other exploration data, if meaningful and material, should be reported including (but not limited to): geological observations; geophysical survey results; geochemical survey results; bulk samples – size and method of treatment; metallurgical test results; bulk density, groundwater, geotechnical and rock characteristics; potential deleterious or contaminating substances.</li> </ul>	<ul> <li>The area was selected for sampling based on geological and geophysical data interpretations by the company.</li> </ul>

Criteria	JORC Code explanation	Commentary
Further work	<ul> <li>The nature and scale of planned further work (eg tests for lateral extensions or depth extensions or large-scale step-out drilling).</li> <li>Diagrams clearly highlighting the areas of possible extensions, including the main geological interpretations and future drilling areas, provided this information is not commercially sensitive.</li> </ul>	<ul> <li>Proposals of further work will be determined after a thorough analysis of the data.</li> </ul>

## Appendix 5B

## Mining exploration entity quarterly report

Introduced 1/7/96. Origin: Appendix 8. Amended 1/7/97, 1/7/98, 30/9/2001.

Name of entity

AUSQUEST LIMITED	
ABN	Quarter ended ("current quarter")
35 091 542 451	30 September 2015

#### Consolidated statement of cash flows

		Current quarter	Year to date	
Cash flows related to operating activities		\$A '000	(3 months)	
			\$A '000	
1.1	Receipts from product sales and related debtors	-	-	
1.2	Payments for	(400)	(400)	
	(a) exploration and evaluation	(499)	(499)	
	(b) development	-	-	
	(c) production	<del>-</del>	-	
	(d) administration	(149)	(149)	
1.3	Dividends received	-	-	
1.4	Interest and other items of a similar nature			
	received	7	7	
1.5	Interest and other costs of finance paid	-	-	
1.6	Income taxes paid	-	-	
1.7	Other	-	-	
	Net Operating Cash Flows	(641)	(641)	
	Cash flows related to investing activities			
1.8	Payment for purchases of:			
	(a) prospects	-	-	
	(b) equity investments	-	-	
	(c) other fixed assets	-	-	
1.9	Proceeds from sale of:			
	(a) prospects	-	-	
	(b) equity investments	-	-	
	(c) other fixed assets	-	-	
1.10	Loans to other entities	-	-	
1.11	Loans repaid by other entities	-	-	
1.12	Other	-	-	
	Net investing cash flows	(-)	(-)	
1.13	Total operating and investing cash flows			
	(carried forward)	(641)	(641)	

	Cash flows related to financing activities		
1.14	Proceeds from issues of shares, options, etc.	-	-
1.15	Proceeds from unissued shares, options etc.	_	-
1.16	Proceeds from borrowings	_	-
1.17	Repayment of borrowings	_	-
1.18	Dividends paid	-	-
1.19	Other (share issue costs)	-	-
	Net financing cash flows	-	-
	Net increase (decrease) in cash held	(641)	(641)
1.20	Cash at beginning of quarter/year to date	2,396	2,396
1.21	Exchange rate adjustments to item 1.20	_	-
1.22	Cash at end of quarter / year to date	1,755	1,755

#### Payments to directors of the entity and associates of the directors Payments to related entities of the entity and associates of the related entities

		Current quarter \$A '000
1.23	Aggregate amount of payments to the parties included in item 1.2	57
1.24	Aggregate amount of loans to the parties included in item 1.10	-

1.25 Explanation necessary for an understanding of the transactions

Executive directors' salaries, superannuation and rental of office space.

Non executive directors have agreed to waive any entitlement to be paid fees until 31 December 2015.

#### Non-cash financing and investing activities

2.1	Details of financing and investing transactions which have had a material effect on consolidated
	assets and liabilities but did not involve cash flows
	None.
	None.

2.2 Details of outlays made by other entities to establish or increase their share in projects in which the reporting entity has an interest

None.			

**Financing facilities available** *Add notes as necessary for an understanding of the position.* 

		Amount available \$A '000	Amount used \$A '000
3.1	Loan facilities	-	-
3.2	Credit standby arrangements	-	-

#### Estimated cash outflows for next quarter

4.1 Exploration and evaluation
--------------------------------

- 4.2 Development
- 4.3 Production
- 4.4 Administration

Total

\$A'000
400
-
-
130
530

### **Reconciliation of cash**

Reconciliation of cash at the end of the quarter (as shown in the consolidated statement of cash flows) to the related items in the accounts is as follows.		Current quarter \$A '000	Previous quarter \$A '000
5.1	Cash on hand and at bank	1,755	2,396
5.2	Deposits at call	-	-
5.3	Bank overdraft	-	-
5.4	Other (Money market/Term Deposit)	-	-
	Total: cash at end of quarter (item 1.22)	1,755	2,396

#### Changes in interests in mining tenements

		Tenement reference	Nature of interest (note (2))	Interest at beginning of quarter	Interest at end of quarter
6.1	Interests in mining tenements relinquished, reduced or lapsed			,	
6.2	Interests in mining tenements acquired or increased				

# **Issued and quoted securities at end of current quarter**Description includes rate of interest and any redemption or conversion rights together with prices and dates.

		Total number	Number quoted	Issue price per security (see note 3) (cents)	Amount paid up per security (see note 3) (cents)
7.1	Preference			, , ,	
	+securities				
	(description)				
7.2	Changes during				
	quarter				
	(a) Increases				
	through issues				
	(b) Decreases				
	through returns of				
	capital, buy-				
	backs,				
7.2	redemptions	406 207 202	407 207 202		
7.3	+Ordinary	496,397,392	496,397,392		
7.4	securities				
7.4	Changes during				
	quarter	500,000	500,000		
	(a) Increases	500,000	500,000		
	through issues (b) Decreases				
	through returns of				
	capital, buy-backs				
7.5	+Convertible				
1.5	debt securities				
	(description)				
7.6	Changes during				
7.0	quarter				
	(a) Increases				
	through issues				
	(b) Decreases				
	through securities				
	matured,				
	converted				
7.7	Options			Exercise price	Expiry date
	(description and	9,900,000	-	7.0 cents	30 Nov 2015
	conversion factor)	68,750,000	68,750,000	4.0 cents	30 Nov 2016
		78,946,976	78,946,976	3.5 cents	30 April 2018
7.8	Issued during				
	quarter				
7.9	Exercised during				
	quarter				
7.10	Expired during				
	quarter				
7.11	Debentures				
	(totals only)				
7.12	<b>Unsecured notes</b>				
	(totals only)				

#### **Compliance statement**

- This statement has been prepared under accounting policies which comply with accounting standards as defined in the Corporations Act or other standards acceptable to ASX (see note 4).
- 2 This statement does give a true and fair view of the matters disclosed.

( Lind )

Sign here: Date: 23 October 2015

Print name: Henko Vos (Company Secretary)

#### **Notes**

- The quarterly report provides a basis for informing the market how the entity's activities have been financed for the past quarter and the effect on its cash position. An entity wanting to disclose additional information is encouraged to do so, in a note or notes attached to this report.
- The "Nature of interest" (items 6.1 and 6.2) includes options in respect of interests in mining tenements acquired, exercised or lapsed during the reporting period. If the entity is involved in a joint venture agreement and there are conditions precedent which will change its percentage interest in a mining tenement, it should disclose the change of percentage interest and conditions precedent in the list required for items 6.1 and 6.2.
- 3 **Issued and quoted securities** The issue price and amount paid up is not required in items 7.1 and 7.3 for fully paid securities.
- The definitions in, and provisions of, AASB 1022: Accounting for Extractive Industries and AASB 1026: Statement of Cash Flows apply to this report.
- Accounting Standards ASX will accept, for example, the use of International Accounting Standards for foreign entities. If the standards used do not address a topic, the Australian standard on that topic (if any) must be complied with.

== == == == ==