

ASX Announcement

21st February 2017

Increased Gold Resource at Eagles Nest project in Western Australia

HIGHLIGHTS

- Mineral Resource estimate significantly increased to 679,900 tonnes @ 1.95g/t for 42,600 oz.
- JORC 2012 compliant Resource increase of 15,800 oz. or 59%
- Indicated Mineral Resource from surface of 150,000 tonnes @ 1.84g/t for 8,900 oz.

Maximus Resources Limited (ASX: MXR) is pleased to inform shareholders of the updated JORC 2012 compliant Mineral Resource estimate at Eagles Nest (see Table 1), following a recent RC drill program. The Eagles Nest deposit is located on the Spargoville shear approximately 7km south of the previously mined high grade Wattle Dam gold mine, now owned by Maximus.

Classification	Tonnes	Au g/t	Ozs
MAIN ZONE			
Inferred	512,400	1.98	32,650
Indicated	150,000	1.84	8,900
FOOTWALL ZONE			
Inferred	17,500	1.89	1,050
Indicated	-	-	-
Total	679,900	1.95	42,600

Table 1: Eagle's Nest Mineral Resource estimate by Classification (Au > 0 g/t top cut at 6 g/t)

The updated Mineral Resource Estimate totalling 679,900 tonnes @ 1.95 g/t for 42,600 ounces of gold represents an increase of 59% over the previous Resource Estimate. This revised Resource Estimate includes results from the recently completed Maximus RC drilling program and historical drilling undertaken by Ramelius Resources as described in the ASX release dated 17/02/2017. The increase in Resource tonnes is primarily due to the extension of the mineralisation to the south, into the recently acquired tenement P15/5545 (See figure 1).

Further evaluation of all available drillhole data has also identified a smaller footwall zone of mineralisation (see Figure 1) with an estimated inferred Resource totalling 17,500 tonnes @ 1.89 g/t Au for 1,050 ounces. This zone remains open to the north, west and down dip.

Drilling density, continuity and confidence in the upper portions of the Eagle Nest Deposit are sufficient to allow this section of the Main Zone to be re-classified into the higher confidence category of Indicated Mineral Resource totalling 150,000 tonnes at 1.84 g/t gold for 8,900 ounces. The ore body has a strike length of 300 metres, dips at 75-80 degrees to the east and extends to 240m below surface. The ore body remains open to the south and down plunge to the north (see Figure 2).

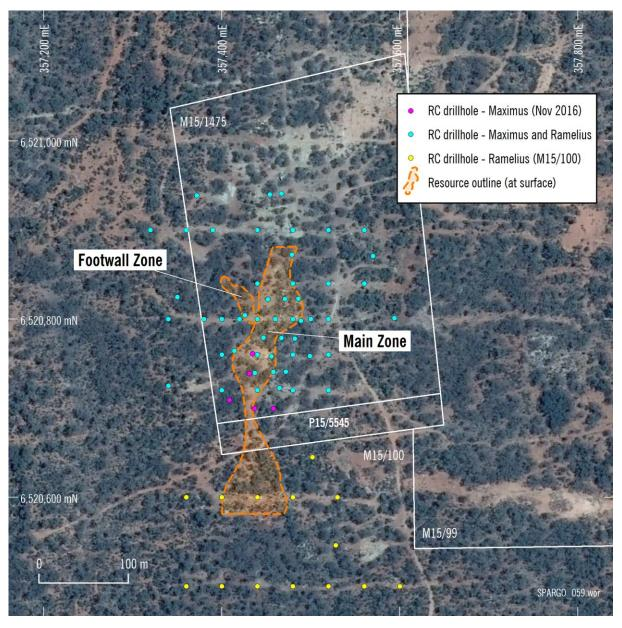


Figure 1: Map displaying the location of all drillholes used in the Mineral Resource estimate, and the location of the newly acquired tenement (P15/5545) to secure the southern extension of the ore body.

The Eagles Nest deposit is located 60km from the Company's recently acquired Burbanks gold Treatment plant (See Figure 3). Burbanks has a capacity of 180,000 tonnes per annum and is currently undergoing refurbishment with an anticipated completion time of Q1 2017.

It is the company's intention to utilise the Burbanks mill to Toll treat 3rd party ore feed whilst it defines and progresses Maximus owned gold resources through the feasibility, approval and production processes.

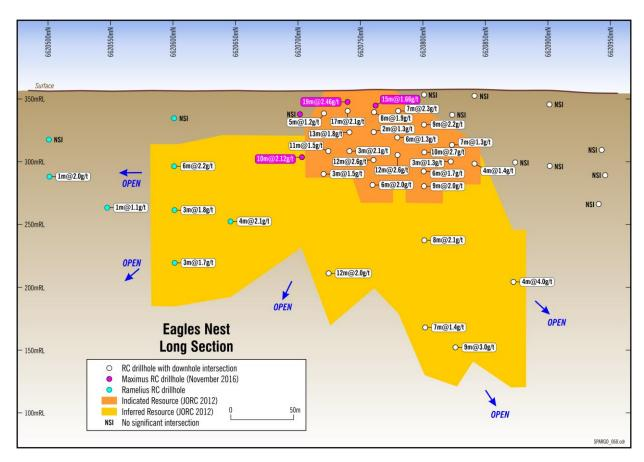


Figure 2: Eagles Nest long section – showing Mineral Resource estimate by classification

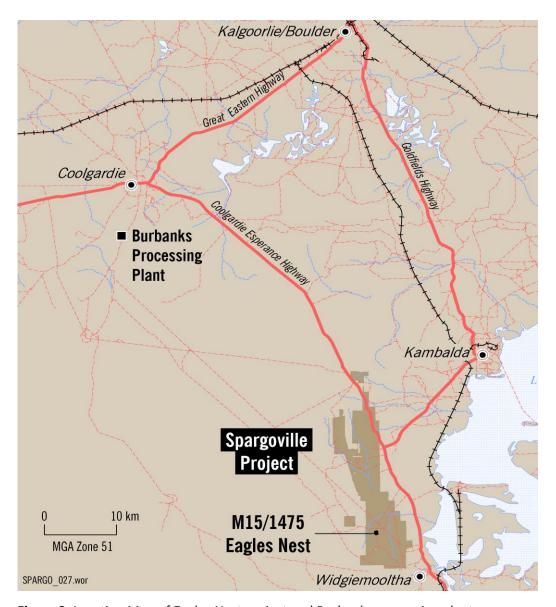


Figure 3: Location Map of Eagles Nest project and Burbanks processing plant

For further information contact

Kevin Malaxos on 08 7324 3172 Kmalaxos@maximusresources.com Duncan Gordon, Adelaide Equity Partners on 08 8232 8800 or 0404 006 444 dgordon@adelaideequity.com.au

Further information relating to Maximus Resources Limited and its diversified exploration projects will be found on Maximus' website: www.maximusresources.com

The information in this report that relates to Exploration Targets and Exploration Results is based on information compiled by Mr Stephen Hogan who is a Member of the Australasian Institute of Mining and Metallurgy. The information that relates to the Mineral Resource Estimate has been compiled by Dr Graeme McDonald who is a Member of the Australasian Institute of Mining and Metallurgy. Both Mr Hogan and Dr McDonald have sufficient experience relevant to the style of mineralisation, the type of deposit under consideration, and the activities being undertaking, to qualify as a Competent Persons as defined in the 2012 Edition of the Australasian Code for Reporting of Exploration results, Mineral Resources and Ore Reserves (the JORC Code). This report is issued in the form and context in which it appears with the written consent of the Competent Persons.

JORC Code, 2012 Edition – Table 1 report template

Section 1 Sampling Techniques and Data

(Criteria in this section apply to all succeeding sections.)

Criteria	JORC Code explanation	Commentary
Sampling techniques	Nature and quality of sampling (eg cut channels, random chips, or specific specialised industry standard measurement tools appropriate to the minerals under investigation, such as down hole gamma sondes, or handheld XRF instruments, etc). These examples should not be taken as limiting the broad meaning of sampling.	The sampling has been carried out using Reverse Circulation (RC) Drilling. All drill holes had samples collected on the drilling rig via a mounted cyclone intervals of every one metre.
	Include reference to measures taken to ensure sample representivity and the appropriate calibration of any measurement tools or systems used.	All documentation indicates that sampling was undertaken as per industry best practice. Sampling of the Maximus drilling was carried out under Maximus' protocols and QAQC procedures. Very good sample recoveries and monitoring of sample splitting should ensure sample representivity. See further details below.
	Aspects of the determination of mineralisation that are Material to the Public Report. In cases where 'industry standard' work has been done this would be relatively simple (eg 'reverse circulation drilling was used to obtain 1 m samples from which 3 kg was pulverised to produce a 30 g charge for fire assay'). In other cases more explanation may be required, such as where there is coarse gold that has inherent sampling problems. Unusual commodities or mineralisation types (eg submarine nodules) may warrant disclosure of detailed information.	RC holes were drilled with a 4.75 inch face-sampling bit, 1m samples were collected through a cyclone and splitter, to form a 2-3kg sample. Ramelius samples were fully pulverized to produce either a 200g or 10g sample for Leachwell or Aqua Regia digest both with an AAS finish. All Maximus samples were fully pulverised at the lab to produce a 50g charge for Fire Assay with ICP-OES finish.
Drilling techniques	Drill type (eg core, reverse circulation, open-hole hammer, rotary air blast, auger, Bangka, sonic, etc) and details (eg core diameter, triple or standard tube, depth of diamond tails, face-sampling bit or other type, whether core is oriented and if so, by what method, etc).	An RC drilling rig was used to collect all samples. The face-sampling RC bit has a diameter of 4.75 inches (12.1 cm).
Drill sample recovery	Method of recording and assessing core and chip sample recoveries and results assessed.	The majority of samples were dry with only wet samples recorded for the deeper drilling by Ramelius. No significant ground water was encountered during drilling and no water egress into holes recorded. For the Maximus drilling, sample recoveries were visually estimated for each metre. All recovery estimates are noted in the logs. Samples recoveries were >90%. Visual inspection of Ramelius drilling bulk samples for each metre also suggests very good and consistent sample recoveries.
	Measures taken to maximise sample recovery and ensure representative nature of the samples.	RC face-sample bits and dust suppression were used to minimise sample loss. RC samples are collected through a cyclone and splitter at the rig, the rejects deposited in a plastic bag, and the lab samples up to 3kg collected.

Criteria	JORC Code explanation	Commentary
	Whether a relationship exists between sample recovery and grade and whether sample bias may have occurred due to preferential loss/gain of fine/coarse material.	No apparent sample bias or material loss was observed to have taken place during drilling activities. There was no discernable change in the sample recoveries between mineralised, and un mineralised samples.
	Whether core and chip samples have been geologically and geotechnically logged to a level of detail to support appropriate Mineral Resource estimation, mining studies and metallurgical studies.	All chips were geologically logged by Ramelius and Maximus geologists using company specific logging schemes. This level is considered appropriate to support the Mineral Resource estimate. No geotechnical logging was undertaken.
	Whether logging is qualitative or quantitative in nature. Core (or costean, channel, etc) photography.	Logging of RC chips records lithology, mineralogy, mineralisation, weathering, colour and other features of the samples. All samples are wet-sieved and stored in a chip tray.
Logging	The total length and percentage of the relevant intersections logged.	All holes were logged in full.
Sub-sampling techniques and sample preparation	If core, whether cut or sawn and whether quarter, half or all core taken.	No core was collected.
	If non-core, whether riffled, tube sampled, rotary split, etc and whether sampled wet or dry.	All 1 metre drill samples collected from a rig mounted cyclone were passed through a splitter, and an average 2-3 kg sample collected in a pre numbered calico bag. The majority of samples were collected dry.
	For all sample types, the nature, quality and appropriateness of the sample preparation technique.	All samples were prepared at the Intertek (Genalysis) Laboratory in Kalgoorlie. Samples were dried, and the whole sample pulverised to 85% passing 75um. The procedures are commonly used within the industry for this type of mineralisation.
	Quality control procedures adopted for all sub-sampling stages to maximise representivity of samples	Ramelius did not use field based QAQC procedures but relied upon laboratory standards and repeats. For the Maximus drilling, a duplicate field samples was inserted at a rate of approximately 1 in 50 samples. No apparent issues were reported.
	Measures taken to ensure that the sampling is representative of the in situ material collected, including for instance results for field duplicate/second-half sampling.	One metre samples collected from the cyclone are split on the rig using riffle-splitter. This is monitored by the rig geologist. Samples for the laboratory are collected to weigh less than 3kg to ensure total preparation at the pulverisation stage. No apparent issue with field duplicates were reported.
	Whether sample sizes are appropriate to the grain size of the material being sampled.	There is potentially coarse gold in the system, however observed grades are not excessive. Therefore the sample sizes are considered appropriate given the particle size and the preference to keep the sample weight below a targeted 3kg mass.
Quality of assay data and	The nature, quality and appropriateness of the assaying and laboratory procedures used and whether the technique is considered partial or	All samples were analysed at the Intertek (Genalysis) Laboratory in Perth. For the Ramelius samples the analytical method used was either

Criteria	JORC Code explanation	Commentary
laboratory tests	total.	200g or 10g Leachwell or Aqua Regia digest both with an AAS finish. For the Maximus samples, a nominal 50g were used for analysis by Fire Assay with ICP-OES finish. These methods are considered to be appropriate for the material and mineralisation. Comparisons between methods are reasonable indicating that the analytical methods adopted report total gold content.
	For geophysical tools, spectrometers, handheld XRF instruments, etc, the parameters used in determining the analysis including instrument make and model, reading times, calibrations factors applied and their derivation, etc.	Not Applicable.
	Nature of quality control procedures adopted (eg standards, blanks, duplicates, external laboratory checks) and whether acceptable levels of accuracy (ie lack of bias) and precision have been established.	Maximus protocol for RC programmes is for Field Standards (Certified Reference Materials) and Blanks inserted at a rate of 2 Standards per 100 samples, and one blank per 100 samples Field Duplicates are generally inserted at a rate of approximately 1 in 50.
		At the Laboratory, regular assay Repeats, Lab Standards, Checks and Blanks are analysed.
		Results of the Field and Lab QAQC were checked on assay receipt using QAQCR software. All assays passed QAQC protocols, showing no significant level of contamination or sample bias. Analysis of field duplicate assay data suggests appropriate levels of sampling precision, with less than 10% pair difference.
		Ramelius did not use field based QAQC procedures but relied upon laboratory standards and repeats.
Verification of sampling and assaying	The verification of significant intersections by either independent or alternative company personnel.	Significant results were checked by the Exploration Manager.
	The use of twinned holes.	No twin holes were used during the resource estimation.
	Documentation of primary data, data entry procedures, data verification, data storage (physical and electronic) protocols.	Logging data is entered into a spreadsheet, then electronically to the Database Geologist in the office. Assay files are received electronically from the Laboratory. All data is stored in a Access database system, and maintained by the Database Manager.
	Discuss any adjustment to assay data.	No assay data was adjusted. The lab's primary Au field is the one used for plotting and resource purposes. No averaging is employed.
Location of data points	Accuracy and quality of surveys used to locate drill holes (collar and down-hole surveys), trenches, mine workings and other locations used in Mineral Resource estimation.	All Maximus RC locations were determined by differential GPS with an accuracy of 1m in Northing and Easting. Down hole surveys including dip and azimuth were acquired by down hole camera.

Criteria	JORC Code explanation	Commentary
		All Ramelius RC locations were determined by hand held GPS and confirmed via their positions relative to the Maximus drilling.
	Specification of the grid system used.	Grid projection is GDA94, MGA Zone 51.
	Quality and adequacy of topographic control.	RL's for Maximus holes were measured with the aid of differential GPS. RL's for Ramelius holes were measured with the aid of a hand held GPS.
Data spacing and distribution	Data spacing for reporting of Exploration Results.	The drillholes are spaced along traverses approximately 20m apart. Southern drill lines are 50m apart.
	Whether the data spacing and distribution is sufficient to establish the degree of geological and grade continuity appropriate for the Mineral Resource and Ore Reserve estimation procedure(s) and classifications applied.	The spacing and distribution is considered sufficient to establish the degree of geological and grade continuity appropriate for the Mineral Resource and Ore Reserve estimation procedure(s) and classifications applied.
	Whether sample compositing has been applied.	All sample intervals are 1m. Therefore, no sample compositing has been applied.
Orientation of data in relation to geological structure	Whether the orientation of sampling achieves unbiased sampling of possible structures and the extent to which this is known, considering the deposit type.	The orientation of the drill lines (270° azimuth) is approximately perpendicular to the strike of the regional geology and mineralisation. The majority of holes were drilled approximately -60° angled to the west.
	If the relationship between the drilling orientation and the orientation of key mineralised structures is considered to have introduced a sampling bias, this should be assessed and reported if material.	It is considered that the majority of holes have been drilled at an angle to a steeply east dipping mineralised structure and as such the reported intersection lengths are considered to be greater than the true thickness of mineralisation. The true thickness are estimated to be approximately 80% of the reported down hole intersections.
Sample security	The measures taken to ensure sample security.	Pre-numbered calico sample bags were collected and transported by company transport to the Intertek (Genalysis) Laboratory in Kalgoorlie. Pulps were despatched by Intertek to their laboratory in Perth for assaying.
Audits or reviews	The results of any audits or reviews of sampling techniques and data.	Sampling and assaying techniques are industry-standard. No specific audits or reviews have been undertaken at this stage.

Section 2 Reporting of Exploration Results

(Criteria listed in the preceding section also apply to this section.)

Criteria	JORC Code explanation	Commentary

Criteria	JORC Code explanation	Commentary
Mineral tenement and land tenure status	Type, reference name/number, location and ownership including agreements or material issues with third parties such as joint ventures, partnerships, overriding royalties, native title interests, historical sites, wilderness or national park and environmental settings.	The Mineral Resource and RC drilling are located within tenement M15/1475, M15/0100 and P15/5545. M15/1475 and P15/5545 are owned 100% by Maximus Resources and Maximus have 100% of the gold rights on M15/0100.
	The security of the tenure held at the time of reporting along with any known impediments to obtaining a licence to operate in the area	The tenements are in good standing with the WA DMP.
Exploration done by other parties	Acknowledgment and appraisal of exploration by other parties.	ML15/1475 has a long, sporadic history of mining dating back to the late 1800,s. Work consisting of sinking several, timbered shafts to 10m in depth, on the identified gold lodes. Production records of this period are unknown, however several large nuggets, ie 70oz, 1130oz are reported in 1930, and another 10oz nugget in 2015
		Aircore and RC drilling was completed by Ramelius Resources in the period 2007-2012 and assay data was incorporated into the design of this drilling program undertaken by Maximus Resources.
Geology	Deposit type, geological setting and style of mineralisation.	The geology is dominated by Archean mafic/ultramafic and sedimentary lithologies. Hydrothermal vein and shear related gold mineralisation is being targeted by the exploration. The geological setting, rock types, alteration, and nature of the gold are suggestive of a Wattle Dam style of mineralisation.
Drill hole Information	A summary of all information material to the understanding of the exploration results including a tabulation of the following information for all Material drill holes: o easting and northing of the drill hole collar o elevation or RL (Reduced Level – elevation above sea level in metres) of the drill hole collar o dip and azimuth of the hole o down hole length and interception depth o hole length. If the exclusion of this information is justified on the basis that the information is not Material and this exclusion does not detract from the understanding of the report, the Competent Person should clearly explain why this is the case.	The mineralisation has been defined by a total of 69 RC holes for a total of 7,589m. Hole locations are shown in Figure 1 of the release and details of all drilling have been published previously. Intersections are shown on the long section (Figure 2) within the accompanying release.
Data aggregation methods	In reporting Exploration Results, weighting averaging techniques, maximum and/or minimum grade truncations (eg cutting of high grades) and cut-off grades are usually Material and should be stated.	Grades are reported as down-hole length-weighted averages of grades above 1 ppm Au, with maximum internal dilution of 2 metre and minimum width of 2 metres. No top cuts have been applied to the reporting of the assay results. A top cut of 6g/t Au was used in the Mineral Resource estimate.

Criteria	JORC Code explanation	Commentary
	Where aggregate intercepts incorporate short lengths of high grade results and longer lengths of low grade results, the procedure used for such aggregation should be stated and some typical examples of such aggregations should be shown in detail.	Higher grade intervals are included in the reported grade intervals. All sample intervals are 1m in length and as such all intervals and grades are considered equally.
	The assumptions used for any reporting of metal equivalent values should be clearly stated.	No metal equivalent values are reported.
Relationship between	These relationships are particularly important in the reporting of Exploration Results.	It is interpreted that the mineralisation is hosted within a steeply east dipping shear zone.
mineralisation widths and intercept	If the geometry of the mineralisation with respect to the drill hole angle is known, its nature should be reported.	It is considered that the majority of holes have been drilled at an angle to this structure and as such the reported intersection lengths are
lengths	If it is not known and only the down hole lengths are reported, there should be a clear statement to this effect (eg 'down hole length, true width not known').	considered to be greater than the true thickness of mineralisation. The true thickness are estimated to be approximately 80% of the reported down hole intersections.
Diagrams	Appropriate maps and sections (with scales) and tabulations of intercepts should be included for any significant discovery being reported These should include, but not be limited to a plan view of drill hole collar locations and appropriate sectional views.	Appropriate diagrams are included as part of the accompanying release, including a plan of drill hole collar locations and defined Mineral Resource areas as well as a representative long section.
Balanced reporting	Where comprehensive reporting of all Exploration Results is not practicable, representative reporting of both low and high grades and/or widths should be practiced to avoid misleading reporting of Exploration Results.	No new exploration results are being reported.
Other substantive exploration data	Other exploration data, if meaningful and material, should be reported including (but not limited to): geological observations; geophysical survey results; geochemical survey results; bulk samples – size and method of treatment; metallurgical test results; bulk density, groundwater, geotechnical and rock characteristics; potential deleterious or contaminating substances.	See comments below in Section 3 regarding bulk density estimates.
Further work	The nature and scale of planned further work (eg tests for lateral extensions or depth extensions or large-scale step-out drilling).	Mineralisation remains open along strike to the south and down plunge. Follow-up RC drilling will be completed to determine the extent of these
	Diagrams clearly highlighting the areas of possible extensions, including the main geological interpretations and future drilling areas, provided this information is not commercially sensitive.	open areas.

Section 3 Estimation and Reporting of Mineral Resources

(Criteria listed in section 1, and where relevant in section 2, also apply to this section.)

Criteria	JORC Code explanation	Commentary
Database integrity	Measures taken to ensure that data has not been corrupted by, for example, transcription or keying errors, between its initial collection and its use for Mineral Resource estimation purposes. Data validation procedures used.	All data is stored in an Access database system, and maintained by the Database Manager. A separate drill hole database was created in Micromine for the purposes of undertaking the Mineral Resource estimate. A physical check of this database with original assay and data files has been undertaken for both Ramelius and Maximus drilling. No errors have been identified.
Site visits	Comment on any site visits undertaken by the Competent Person and the outcome of those visits. If no site visits have been undertaken indicate why this is the case.	A site visit has been undertaken by the Competent Person, including supervision of the most recent drilling. The Competent Person is satisfied with the data quality, procedures and geological interpretation.
Geological interpretation	Confidence in (or conversely, the uncertainty of) the geological interpretation of the mineral deposit. Nature of the data used and of any assumptions made. The effect, if any, of alternative interpretations on Mineral Resource	Review of the data on geological cross sections (20m apart) was undertaken and a number of relatively simple geological models were considered. The main controlling indicator was Au grade and a nominal 1 ppm minimum cut-off was used in the interpretation of the mineralised envelope.
	estimation. The use of geology in guiding and controlling Mineral Resource estimation. The factors affecting continuity both of grade and geology.	The final model has interpreted the main mineralised zone as two subparallel lodes often separated by up to 3m but also coming together to form a single larger lode particularly at shallower levels. This model reduces the amount of internal dilution by waste material that could be selectively mined out and thus maximising the global Au grade.
Dimensions	The extent and variability of the Mineral Resource expressed as length (along strike or otherwise), plan width, and depth below surface to the upper and lower limits of the Mineral Resource.	Mineralisation at Eagle's Nest extends in a north – south direction for up to 300m with a true width varying between 3m and 14m. The mineralisation extends from surface down to a modelled depth of 240m below the surface.
Estimation and modelling techniques	The nature and appropriateness of the estimation technique(s) applied and key assumptions, including treatment of extreme grade values, domaining, interpolation parameters and maximum distance of extrapolation from data points. If a computer assisted estimation method was chosen include a description of computer software and parameters used. The availability of check estimates, previous estimates and/or mine production records and whether the Mineral Resource estimate takes	A block model was created to represent the mineralised envelope. Blocks were aligned N-S and flagged by oxidation state and SG. The gold grade was estimated into a block model with a cell size is 5mE x 10mN x 5mRL with subcelling to a minimum of 1mE x 2mN x 1mRL. Grade was estimated to the parent block. Due to the relatively narrow nature of the mineralised envelope, small subcells were required to be able to best represent the wireframe model boundaries.
	appropriate account of such data. The assumptions made regarding recovery of by-products.	An Inverse Distance (power = 2) estimation was used with an anisotropic search ellipse created to reflect the orientation and proportions of the mineralised lode.
	Estimation of deleterious elements or other non-grade variables of	The Mineral Resource estimate is constrained by hard boundaries as

Criteria	JORC Code explanation	Commentary
	economic significance (eg sulphur for acid mine drainage	defined by the wireframe representing the extent of the mineralisation.
	characterisation). In the case of block model interpolation, the block size in relation to the average sample spacing and the search employed.	A top cut of 6g/t Au was to reduce the affect and spread of a small number of high grade assays.
	Any assumptions behind modelling of selective mining units.	The block model has been validated along sections and provides a good correlation with existing drill hole data and with the wireframe reference
	Any assumptions about correlation between variables.	model.
	Description of how the geological interpretation was used to control the resource estimates. Discussion of basis for using or not using grade cutting or capping.	Various geological interpretations were considered with negligible effect on the global estimate.
	The process of validation, the checking process used, the comparison of model data to drill hole data, and use of reconciliation data if available.	The Mineral Resource estimate was undertaken using Micromine.
Moisture	Whether the tonnages are estimated on a dry basis or with natural moisture, and the method of determination of the moisture content.	All tonnages are estimated on a dry basis.
Cut-off parameters	The basis of the adopted cut-off grade(s) or quality parameters applied.	No gold cut-off grade has been used in reporting the Mineral Resource estimate. A nominal 1g/t Au cut-off with minimal internal dilution was used in the interpretation of the mineralised domain.
Mining factors or assumptions	Assumptions made regarding possible mining methods, minimum mining dimensions and internal (or, if applicable, external) mining dilution. It is always necessary as part of the process of determining reasonable prospects for eventual economic extraction to consider potential mining methods, but the assumptions made regarding mining methods and parameters when estimating Mineral Resources may not always be rigorous. Where this is the case, this should be reported with an explanation of the basis of the mining assumptions made.	It has been assumed that a traditional open cut selective mining method of drill, blast, load and haul with be used.
Metallurgical factors or assumptions	The basis for assumptions or predictions regarding metallurgical amenability. It is always necessary as part of the process of determining reasonable prospects for eventual economic extraction to consider potential metallurgical methods, but the assumptions regarding metallurgical treatment processes and parameters made when reporting Mineral Resources may not always be rigorous. Where this is the case, this should be reported with an explanation of the basis of the metallurgical assumptions made.	Metallurgical testwork is currently being planned to determine gold recovery rates.
Environmental factors or assumptions	Assumptions made regarding possible waste and process residue disposal options. It is always necessary as part of the process of determining reasonable prospects for eventual economic extraction to consider the potential environmental impacts of the mining and processing operation. While at this stage the determination of potential environmental impacts, particularly for a greenfields project, may not	The mineralisation is located on a granted mining lease. Although there have been no environmental studies undertaken, there are multiple similar mining and processing operations in the region, therefore it is considered likely that any environmental impacts will be manageable.

Criteria	JORC Code explanation	Commentary
	always be well advanced, the status of early consideration of these potential environmental impacts should be reported. Where these aspects have not been considered this should be reported with an explanation of the environmental assumptions made.	
Bulk density	Whether assumed or determined. If assumed, the basis for the assumptions. If determined, the method used, whether wet or dry, the frequency of the measurements, the nature, size and representativeness of the samples.	No direct SG determinations have been undertaken. The values used are taken from the nearby Wattle Dam deposit. The Wattle Dam deposit has a very similar geology to that described at Eagle's Nest.
	The bulk density for bulk material must have been measured by methods that adequately account for void spaces (vugs, porosity, etc), moisture and differences between rock and alteration zones within the deposit.	Bulk density estimates used are : oxide = 2.2 t/m^3 , transitional = 2.4 t/m^3 , fresh = 2.75 t/m^3
	Discuss assumptions for bulk density estimates used in the evaluation process of the different materials.	
Classification	The basis for the classification of the Mineral Resources into varying confidence categories.	The Eagle's Nest Mineral Resource is classified as Indicated and Inferred. Factors taken into account include drill spacing, mineralisation continuity and estimation quality.
	/hether appropriate account has been taken of all relevant factors (ie elative confidence in tonnage/grade estimations, reliability of input ata, confidence in continuity of geology and metal values, quality, uantity and distribution of the data).	The Mineral Resource classification reflects the views of the Competent Person.
	Whether the result appropriately reflects the Competent Person's view of the deposit.	
Audits or reviews	The results of any audits or reviews of Mineral Resource estimates.	No third party audits or reviews of the Mineral Resource estimate have been completed at this time.
Discussion of relative	Where appropriate a statement of the relative accuracy and confidence level in the Mineral Resource estimate using an approach	The Mineral Resource estimate is considered a global resource for both indicated and inferred resource estimations.
accuracy/ confidence	or procedure deemed appropriate by the Competent Person. For example, the application of statistical or geostatistical procedures to quantify the relative accuracy of the resource within stated confidence limits, or, if such an approach is not deemed appropriate, a qualitative discussion of the factors that could affect the relative accuracy and confidence of the estimate.	The Mineral Resource is volume constrained by the geological interpretation. Approximately 80% of the estimate by volume is Inferred, and constrained by a small number of drill holes. Therefore, the Inferred Mineral Resource estimate is more sensitive to change via further infill drilling.
	The statement should specify whether it relates to global or local estimates, and, if local, state the relevant tonnages, which should be relevant to technical and economic evaluation. Documentation should include assumptions made and the procedures used.	As would be expected, the Mineral Resource estimate is sensitive to grade variability.
	These statements of relative accuracy and confidence of the estimate should be compared with production data, where available.	