

ASX RELEASE

ASX: MGV

18 April 2017

# More High Grade Gold Results at Lena

- Assays have been received for a further 14 drill holes from the recent phase one RC drilling campaign at Lena
- Infill drilling at Lena to update the existing resource has intersected:
  - 8m @ 6.4g/t Au from 13m down hole (17MORC034) including;
    - 4m @ 10.9g/t Au from 17m, and
  - 3m @ 6.3g/t Au from 58m (17MORC034)
  - o 5m @ 6.2g/t Au from 46m down hole (17MORC035) including;
    - 1m @ 20.1g/t Au from 48m
  - o 2m @ 10.9g/t Au from 72m down hole (17MORC036)
  - 1m @ 13.1g/t Au from 51m down hole (17MORC038)
  - 2m @ 6.2g/t Au from 6m down hole (17MORC039)
  - o 6m @ 4.7g/t Au from 54m (17MORC039) including;
    - 1m @ 16.3g/t Au from 56m down hole and
  - 3m @ 7.7g/t Au from 80m (17MORC039) including;
    - 1m @ 20.8g/t Au from 82m down hole
- These excellent high grade results will support remodelling of the existing resource
- Assay results are pending for a further 4 drill holes from Lena and Break of Day
- Phase two of the drilling program commenced last week and consists of 35 RC drill holes for ~6,000 metres to extend and infill the gold mineralisation at both Lena and Break of Day

Musgrave Minerals Ltd ("Musgrave" or "the Company") (ASX: **MGV**) is pleased to announce the receipt of assay results for a further 14 drill holes from the Lena gold prospect in the recently completed phase one reverse circulation ("RC") drilling program on the Cue Project in the Murchison region of Western Australia (*Figure 1*). The Cue Project is a joint venture with Silver Lake Resources where Musgrave holds a 60% interest and has elected to increase its interest to 80%.

28 Richardson Street, West Perth WA 6005 Telephone: (61 8) 9324 1061 Fax: (61 8) 9324 1014 Web: <u>www.musgraveminerals.com.au</u> Email: <u>info@musgraveminerals.com.au</u> ACN: 143 890 671 Musgrave Managing Director Rob Waugh commented, "These positive shallow high grade gold results from Lena enhance the will oxide component of the existing resource estimate. With the next phase of drilling well, progressing we are working towards upgrading the Lena and Break of Day Mineral Resources in June 2017, and look forward to continuing to define extensions to the known high grade gold mineralisation."

The first stage of the current RC drilling program has been completed with 44 holes drilled for 4,006m. Assay results for a further four drill holes from both Break of Day and Lena are awaited.

Stage two of the drill program has commenced with four new RC holes completed out of a further 35 planned holes for approximately 6,000m. The stage two program will include both extensional and infill drilling at Break of Day and Lena with a focus on the high grade southern extension at Break of Day.

The objective of the drilling is to complete a new resource estimate by June 2017 that will underpin studies to demonstrate a viable near term path to development.

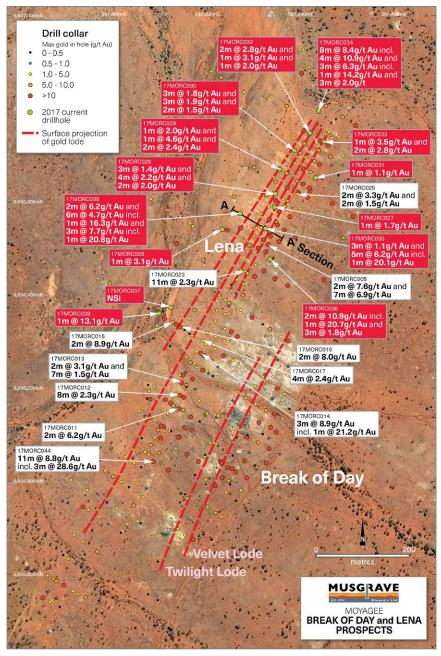


Figure 1: Location plan showing maximum gold in hole plotted at the drill hole collar for Break of Day and Lena gold prospects

### LENA

Assay results for a further 14 drill holes from the recent infill drill program at Lena have been received. The aim of the drilling is to extend and infill the existing mineralisation to improve the shallow resource and to enhance the open cut mining potential at Lena.

Drill hole 17MORC029 intersected 4m @ 2.2g/t Au from 22m down hole, 17MORC034 intersected 8m @ 6.4g/t Au from 13m down hole including 4m @ 10.9g/t Au from 17m and 3m @ 6.3g/t Au from 58m. Drill hole 17MORC035 intersected 5m @ 6.2g/t Au from 46m down hole including 1m @ 20.1g/t Au from 48m with the hole terminating in mineralisation.

17MORC036 intersected **2m** @ **10.9g/t Au** from 72m and 17MORC038 intersected **1m** @ **13.1g/t Au** from 51m down hole (*Figure 1*).

Drill hole 17MORC039 was drilled back toward the east (Figure 2) to better define the width of this mineralisation and intersected multiple zones including, 2m @ 6.2g/t Au from 6m, 1m @ 3.3g/t Au from 26m, 6m @ 4.7g/t Au from 54m including 1m @ 16.3g/t Au from 56m, 2m @ 3.7g/t Au from 69m and 3m @ 7.7g/t Au from 80m, including 1m @ 20.8q/t Au from 82m down hole (Figure 2). The mineralisation at Lena is open down dip. See Table 1(a) for a full list of drill holes and significant assay results.

The mineralisation at Lena is confirmed to occur in vertical to steeply dipping, semi-parallel quartz lodes hosting gold within a mafic-ultramafic stratigraphic sequence. The gold mineralisation is currently open along strike and down plunge.

The Lena deposit is currently defined along a 1.6km strike length and hosts a total combined Mineral Resource of 1.273Mt @ 1.86g/t Au for 76,000oz Au (see ASX announcement 26 October 2016, "2016 Annual Report – Replacement Report").

The near surface high grade gold at Lena has the potential to be mined through open cut methods and due to its close proximity (*Figure 1*), may enhance the economics of any potential future development at Break of Day.

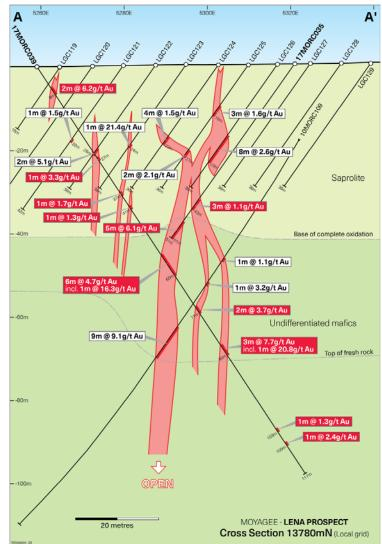


Figure 2: Lena cross section 13780mN – local grid (vertical section through mineralisation)

There is significant potential to continue to improve the grade and increase the gold resources at Lena and Break of Day with further drilling.

Assay results for a further four drill holes at Lena and Break of Day are expected within a week.

### THE CUE PROJECT

The Cue Project ("the Project") is a Farm-In and Joint Venture Agreement with Silver Lake Resources Limited ("Silver Lake") (ASX: SLR). Musgrave has met the Stage 1 Earn-In holding a 60% Joint Venture interest in the Project and has elected to progress to Stage 2 and increase its equity to 80%. The Project consists of the Moyagee Gold and Hollandaire Copper Resources (see ASX announcement 25 November 2015, "Musgrave Secures Advanced Gold and Copper Project") and surrounding tenure in the highly prospective Murchison province of Western Australia (*Figure 3*).

The Company believes there is significant potential to extend existing mineralisation and also discover new high grade mineralisation within the Project area, shown by the recent drilling success at Break of Day and Lena.

### Enquiries:

Rob Waugh Managing Director Musgrave Minerals Limited +61 8 9324 1061

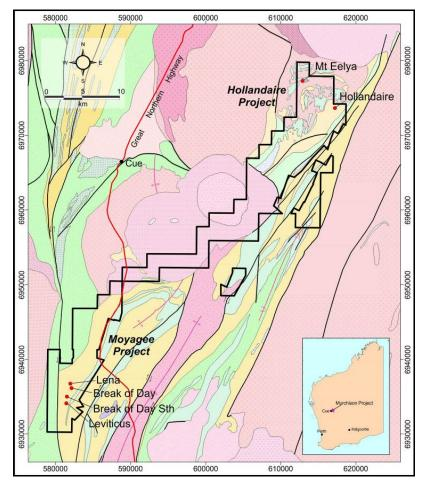


Figure 3: Cue Project location plan

#### About Musgrave Minerals

Musgrave Minerals Limited is an active Australian gold and base metals explorer. The Cue Project in the Murchison region of Western Australia is an advanced gold and copper project. Musgrave's focus is to increase gold and copper resources through discovery and extensional drilling to underpin studies that will demonstrate a viable path to development in the near term. Musgrave also holds an active epithermal Ag-Pb-Zn-Cu project in the prospective silver and base metals province of the southern Gawler Craton of South Australia and a large exploration footprint in the Musgrave Province in South Australia. Musgrave has a powerful shareholder base with three mining and exploration companies currently participating as cornerstone investors.

#### Competent Person's Statement

#### **Exploration Results**

The information in this report that relates to Exploration Targets and Exploration Results is based on information compiled and/or thoroughly reviewed by Mr Robert Waugh, a Competent Person who is a Fellow of the Australasian Institute of Mining and Metallurgy (AusIMM) and a Member of the Australian Institute of Geoscientists (AIG). Mr Waugh is Managing Director and a full-time employee of Musgrave Minerals Ltd. Mr Waugh has sufficient experience that is relevant to the style of mineralisation and type of deposit under consideration to qualify as a Competent Person as defined in the 2012 Edition of the 'Australasian Code for Reporting of Exploration Results, Mineral Resources and Ore Reserves'. Mr Waugh consents to the inclusion in the report of the matters based on his information in the form and context in which it appears.

#### Forward Looking Statements

This document may contain certain forward-looking statements. Forward-looking statements include, but are not limited to statements concerning Musgrave Minerals Limited's (Musgrave's) current expectations, estimates and projections about the industry in which Musgrave operates, and beliefs and assumptions regarding Musgrave's future performance. When used in this document, words such as "anticipate", "could", "plan", "estimate", "expects", "seeks", "intends", "may", "potential", "should", and similar expressions are forward-looking statements. Although Musgrave believes that its expectations reflected in these forward-looking statements are reasonable, such statements are subject to known and unknown risks, uncertainties and other factors, some of which are beyond the control of Musgrave and no assurance can be given that actual results will be consistent with these forward-looking statements.

## Table 1(a): Summary of Drill Hole Locations and Significant Assay Intervals

Drill Hole ID	Drill Type	Prospect	Easting (m)	Northing (m)	Azimuth (deg)	Dip (deg)	RL (m)	Total Depth (m)	Sample Type	From (m)	Interval (m)	Au (g/t)	Lode
									Individual 1m	37	1	3.1	Lena
17MORC026	RC	Lena	582032	6936541	120	-55	412.0	75	Individual 1m	46	1	1.4	Lena
									Individual 1m	60	1	1.6	Lena
4710000007			500440						Individual 1m	43	1	1.2	Lena
17MORC027	RC	Lena	582143	6936590	300	-60	412.4	75	Individual 1m	68	1	1.7	Lena
									Individual 1m	20	1	2.0	Lena
17MORC028	RC	Lena	582155	6936671	300	-60	411.7	63	Individual 1m	31	1	4.6	Lena
									Individual 1m	47	2	2.4	Lena
									Individual 1m	6	3	1.4	Lena
									Individual 1m	22	4	2.2	Lena
17MORC029	BC	Long	E92146	6 6936618	300	-60	412.1	105	Individual 1m	29	1	1.2	Lena
17MORC029	RC	Lena	582146						Individual 1m	32	1	1.6	Lena
									Individual 1m	47	2	2.0	Lena
									Individual 1m	83	1	1.3	Lena
							411.5		Individual 1m	16	3	1.8	Lena
									Individual 1m	22	1	1.3	Lena
17MORC030	RC	Lena	582187	6936710	300	-60		411.5 81	Individual 1m	42	3	1.9	Lena
									Individual 1m	52	2	1.5	Lena
									Individual 1m	62	1	2.9	Lena
17MORC031	RC	Lena	582231	6936653	300	-60	412.6	75	Individual 1m	39	1	1.1	Lena
									Individual 1m	10	2	2.8	Lena
									Individual 1m	22	1	3.1	Lena
17MORC032	RC	Lena	582220	6936749	300	-60	411.1	411.1 99	Individual 1m	49	1	2.0	Lena
									Individual 1m	60	1	1.1	Lena
									Individual 1m	62	1	1.1	Lena
		Lena	a 582250	6936729	300	-60	411.7	63	Individual 1m	22	1	1.6	Lena
17MORC033	RC								Individual 1m	27	1	3.5	Lena
									Individual 1m	30	2	2.7	Lena

Drill Hole ID	Drill Type	Prospect	Easting (m)	Northing (m)	Azimuth (deg)	Dip (deg)	RL (m)	Total Depth (m)	Sample Type	From (m)	Interval (m)	Au (g/t)	Lode
		Lena		6936796	300	-60	410.8	87	Individual 1m	13	8	6.4	Lena
									including	17	4	10.9	Lena
17110000001	50		500000						Individual 1m	25	1	1.7	Lena
17MORC034	RC		582238						Individual 1m	58	3	6.3	Lena
									including	59	1	14.2	Lena
									Individual 1m	67	3	2.0	Lena
									Individual 1m	40	3	1.1	Lena
17MORC035	RC	Lena	582124	6936543	300	-55	412.6	51	Individual 1m	46	5	6.2	Lena
									including	48	1	20.1	Lena
									Individual 1m	72	2	10.9	Lena
17MORC036	RC	Lena	582134	6936478	300	-60	413.2	111	includes	72	1	20.7	Lena
									Individual 1m	102	3	1.8	Lena
17MORC037	RC	Lena	581922	6936374	120	-60	412.6	75		NSI			Lena
			581896	6936361	120	-60	412.2	303	Individual 1m	51	1	13.1	Lena
17MORC038	RC	Lena							Individual 1m	192	1	1.8	Lena
									Individual 1m	223	1	1.1	Lena
									Individual 1m	6	2	6.2	Lena
									Individual 1m	26	1	3.3	Lena
									Individual 1m	36	1	1.7	Lena
									Individual 1m	40	1	1.3	Lena
									Individual 1m	54	6	4.7	Lena
17MORC039	RC	Lena	582070	6936576	120	-55	412.0	412.0 117	including	56	1	16.3	Lena
									Individual 1m	69	2	3.7	Lena
									Individual 1m	80	3	7.7	Lena
									including	82	1	20.8	Lena
									Individual 1m	102	1	1.3	Lena
									Individual 1m	108	1	2.4	Lena

Notes to Table 1(a)

1. An accurate dip and strike and the controls on mineralisation are only interpreted and the true width of mineralisation is not yet confirmed although it is likely be 50-80% of the intersection width.

2. At Break of Day and Lena composite 6 metre samples were collected. One metre individual samples within the vein lodes were submitted for priority analysis and where 6m composite assays were greater than 0.1g/t Au. All samples are analysed using a 50g fire assay with ICP-MS (inductively coupled plasma - mass spectrometry) finish gold analysis (0.005ppm detection limit) by Genalysis-Intertek in Maddington, Western Australia.

3. g/t (grams per tonne), ppm (parts per million), ppb (parts per billion), X = below detection limit

gr (grans per torme), ppm (parts per torme), pp (parts per torme), x = 200 a decore interval
 NSI (No Significant intersection) – No gold assay above 1g/t.
 Velvet = Interpreted Velvet Gold Lode; Twilight = Interpreted Twilight Gold Lode
 Intersections are calculated over intervals >1g/t where zones of internal dilution are not weaker than 2m @ 0.5g/t Au

---ENDS---

## JORC TABLE 1 Section 1 Sampling Techniques and Data

Criteria	Explanation	Commentary
Sampling techniques	Nature and quality of sampling (e.g. cut channels, random chips, or specific specialised industry standard measurement tools appropriate to the minerals under investigation, such as down hole gamma sondes, or handheld XRF instruments, etc). These examples should not be taken as limiting the broad meaning of sampling.	<ul> <li>Sampling is undertaken using standard industry practices including the use of duplicates and standards at regular intervals.</li> <li>All Reverse circulation (RC) samples are split to 1-3kg in weight through a cyclone splitter on the drill rig.</li> <li>A Thermo Scientific Niton GoldD XL3+ 950 Analyser is available on site to aid geological interpretation. No XRF results are reported.</li> </ul>
	Include reference to measures taken to ensure sample representivity and the appropriate calibration of any measurement tools or systems used.	All co-ordinates are in UTM grid (GDA94 Z50) and drill hole collars have been surveyed by differential GPS to an accuracy of 0.01m.
	Aspects of the determination of mineralisation that are Material to the Public Report. In cases where 'industry standard' work has been done this would be relatively simple (eg 'reverse circulation drilling was used to obtain 1m samples from which 3kg was pulverised to produce a 30g charge for fire assay'). In other cases more explanation may be required, such as where there is coarse gold that has inherent sampling problems. Unusual commodities or mineralisation types (eg submarine nodules) may warrant disclosure of detailed information.	RC samples were collected as 6m composites for all drill holes in the current program. One metre individual samples are immediately submitted for analysis where a high probability of mineralisation occurs (e.g. quartz vein lode or massive sulphide). All one metre samples are split to 1-3kg in weight through a cyclone splitter which is air blasted clean at the end of each 6m rod. Individual samples weigh less than 3kg to ensure total preparation at the laboratory pulverization stage. The sample size is deemed appropriate for the grain size of the material being sampled. Samples are sent to the Genalysis – Intertek laboratory in Maddington. Samples are pulverized to 85% passing -75um and four metre composite samples are analysed using a 50g fire assay with ICP-MS (inductively coupled plasma - mass spectrometry) finish gold analysis (0.005ppm detection limit). Individual one metre gold samples are analysed using a 50g fire assay with ICP-MS finish for gold.
Drilling techniques	Drill type (e.g. core, reverse circulation, open- hole hammer, rotary air blast, auger, Bangka, sonic, etc) and details (e.g. core diameter, triple or standard tube, depth of diamond tails, face- sampling bit or other type, whether core is oriented and if so, by what method, etc).	An RC drilling program was undertaken by Ausdrill with a 5 5/8 inch hammer. A total of 32 RC holes have to date been drilled in this program a Break of Day and Lena. Prior to this program a total of more than 40 RC holes and 7 diamond drill holes have been drilled by MGV at Break of Day to date. This is MGV's first drilling campaign specifically targeting the Lena deposit. Historically Silver Lake Resources Ltd (SLR) undertook RC drilling at Break or Day and Lena between 2010 and 2013 with a number of companies intermittently drilling prior to 2009. A combination of historical RAB, aircore, RC and diamond drilling has beer utilised by multiple companies over a thirty year period across the broader project area.
Drill sample recovery	Method of recording and assessing core and chip sample recoveries and results assessed. Measures taken to maximise sample recovery	RC bulk sample weights are observed and noted in a field Toughbool computer by MGV field staff. Drillers use industry appropriate methods to maximise sample recovery
	and ensure representative nature of the samples.	and minimise downhole contamination. A cyclone splitter was utilised to split 1-3kg of sample by weight. The splitter is air blasted clean at the end of each 6m rod.
	Whether a relationship exists between sample recovery and grade and whether sample bias may have occurred due to preferential loss/gain of fine/coarse material.	No significant sample loss or bias has been noted.
Logging Sub-sampling	Whether core and chip samples have been geologically and geotechnically logged to a level of detail to support appropriate Mineral Resource estimation, mining studies and metallurgical studies.	All geological, structural and alteration related observations are stored in the database.
	Whether logging is qualitative or quantitative in nature. Core (or costean, channel, etc) photography.         The total length and percentage of the relevant	Logging of lithology, structure, alteration, mineralisation, colour and other features of core or RC chips is undertaken on a routine 1m basis. All drill holes are logged in full on completion.
	intersections logged. If core, whether cut or sawn and whether	No diamond drilling was undertaken during this program.
techniques and sample	quarter, half or all core taken. If non-core, whether riffled, tube sampled,	RC samples are routinely cyclone split and kept dry by the use of
preparation	rotary split, etc and whether sampled wet or dry.	pressurised air. No wet sampling occurred.

	For all sample types, the nature, quality and	Drill sample preparation and base metal and precious metal analysis is
	appropriateness of the sample preparation	undertaken by a registered laboratory (Genalysis - Intertek). Sample
	technique. Quality control procedures adopted for all sub- sampling stages to maximise representivity of	preparation by dry pulverisation to 85% passing 75 micron. Field QC procedures involve the use of certified reference standards (1:50), duplicates (~1:30) and blanks (1:50) at appropriate intervals for early stage
	samples. Measures taken to ensure that the sampling is	exploration programs. High, medium and low gold standards are used. Sampling is carried out using standard protocols and QAQC procedures as
	representative of the in situ material collected, including for instance results for field	per industry practice. Duplicate samples are inserted (~1:30) and more frequently when in high
	duplicate/second-half sampling. Whether sample sizes are appropriate to the grain size of the material being sampled.	grade gold veins, and routinely checked against originals. Sample sizes are considered appropriate for grain size of sample material to give an accurate indication of gold mineralisation at Break of Day. Sample is collected from full width of sample interval to ensure it is representative of
Quality of assay data and laboratory tests	The nature, quality and appropriateness of the assaying and laboratory procedures used and whether the technique is considered partial or total.	samples lithology. One metre individual samples are analysed through potential gold mineralised zones. Analysis is by 50g fire assay with ICP-MS finish for gold. On six metre composite samples, analysis is undertaken by Intertek- Genalysis (a registered laboratory), with 50g fire assay with ICP-MS finish undertaken for gold. Internal certified laboratory QAQC is undertaken including check samples, blanks and internal standards.
	For geophysical tools, spectrometers, handheld	This methodology is considered appropriate for base metal mineralisation and gold at the exploration phase. No geophysical tools were used to estimate mineral or element
	XRF instruments, etc, the parameters used in determining the analysis including instrument make and model, reading times, calibrations factors applied and their derivation, etc.	percentages. Musgrave utilise a Thermo Scientific Niton GoldD XL3+ 950 Analyser to aid geological interpretation.
	Nature of quality control procedures adopted (e.g. standards, blanks, duplicates, external laboratory checks) and whether acceptable levels of accuracy (i.e. lack of bias) and precision have been established.	Standards, duplicates, blanks, and repeats are utilised as standard procedure. Certified reference materials that are relevant to the type and style of mineralisation targeted are inserted at regular intervals.
Verification of sampling and assaying	The verification of significant intersections by either independent or alternative company personnel.	Samples are verified by the geologist before importing into the main database (Datashed).
	The use of twinned holes.	No twin holes have been drilled by Musgrave Minerals Ltd during this program.
	Documentation of primary data, data entry procedures, data verification, data storage (physical and electronic) protocols.	Primary data is collected using a standard set of templates. Geological sample logging is undertaken on one metre intervals for all RC drilling with colour, structure, alteration and lithology recorded for each interval. Data is verified before loading to the database. Geological logging of all samples is undertaken.
	Discuss any adjustment to assay data.	No adjustments or calibrations are made to any assay data reported.
Location of data points	Accuracy and quality of surveys used to locate drill holes (collar and down-hole surveys), trenches, mine workings and other locations used in Mineral Resource estimation.	All maps and locations are in UTM grid (GDA94 Z50) and have been surveyed or measured by hand-held GPS with an accuracy of >±5 metres. Down hole surveys are undertaken using the axis digital clinometer down hole tool in either continuous reading mode or at regular 20m intervals.
	Specification of the grid system used.	Drill hole and sample site co-ordinates are in UTM grid (GDA94 Z50) and converted from local grid references.
	Quality and adequacy of topographic control.	Historical drill hole collars and RL's are surveyed by qualified surveyors in most instances in the resource areas. Differential GPS is used to survey drill hole collars with an accuracy of +-0.01 metre including RL's.
Data spacing and distribution	Data spacing for reporting of Exploration Results.	Variable drill hole spacings are used to adequately test targets and are determined from geochemical, geophysical and geological data together with historical drilling information. At present at Break of Day a general pattern of 20-40m drill spacings on 25m spaced sections is underway.
		Historical drill hole spacings at Break of Day are variable although SLR drilled a number of holes at approximately 20m on 50m sections in 2011-12.
	Whether the data spacing and distribution is sufficient to establish the degree of geological and grade continuity appropriate for the Mineral Resource and Ore Reserve estimation procedure(s) and classifications applied.	There is a current JORC 2004 mineral resource at Break of Day defined by Silver Lake Resources. The Mineral Resources and Ore Reserve estimate at Break of Day was first prepared and disclosed in accordance with the 2004 Edition of the Australian Code of Reporting of Mineral Resources and Ore Reserves (JORC 2004) and have not have not been updated since to comply with JORC 2012 on the basis that the information had not materially changed since it was last reported. For further details refer to SLR ASX announcement 26 August 2016:

	Whether sample compositing has been applied.	One metre individual samples routinely split by the drill rig cyclone are undertaken for all RC drill holes but only submitted for analysis where there is a high probability of mineralisation from geological interpretation of the drill samples. Six metre sample compositing has also been undertaken for all drill holes in the current program. Composite sampling is undertaken using a stainless steel spear (trowel) at one metre samples and combined in a calico bag.
Orientation of data in relation to	Whether the orientation of sampling achieves unbiased sampling of possible structures and	Drilling is designed to cross the mineralisation as close to perpendicular as possible.
geological structure	the extent to which this is known, considering the deposit type.	Most drill holes are designed at a dip of approximately -60 degrees. The mineralisation at Break of Day and Lena is interpreted to dip between 70-90 degrees to the west.
		Drill intersections at Break of Day are interpreted to be between 50-80% of the drill intersection width.
	If the relationship between the drilling orientation and the orientation of key mineralised structures is considered to have introduced a sampling bias, this should be assessed and reported if material.	No orientation based sampling bias is known at this time.
Sample security	The measures taken to ensure sample security.	Chain of custody is managed by internal staff. Drill samples are stored on site and transported by a licenced reputable transport company to a registered laboratory in Perth (Genalysis-Intertek at Maddington). When at the laboratory samples are stored in a locked yard before being processed and tracked through preparation and analysis (Lab-Trak system).
Audits or reviews	The results of any audits or reviews of sampling techniques and data.	No external audits or reviews of modelling techniques and data have been undertaken.

## Section 2 Reporting of Exploration Results

Criteria	Explanation	Commentary
Mineral tenement and land tenure status	Type, reference name/number, location and ownership including agreements or material issues with third parties such as joint ventures, partnerships, overriding royalties, native title interests, historical sites, wilderness or national park and environmental settings.	The Break of Day prospect is located on granted mining lease M21/106 and the primary tenement holder is Silver Lake Resources Ltd. Musgrave minerals commenced a Farm-In and Joint Venture on the project on 24 November 2015 (see MGV ASX announcement 25 November 2015: "Musgrave Secures Advanced Gold and Copper Project". Musgrave has secured a 60% equity interest in the joint venture (see MGV ASX announcement 8 February 2017: "Musgrave Completes Stage 1 Earn- In on Cue Project". The Mt Eelya prospect is located on granted exploration licence E20/608 and the primary tenement holder is Silver Lake Resources Ltd. The Hollandaire and Hollandaire West deposits are located on E20/699 and the primary tenement holder is Cue Minerals Pty Ltd a 100% subsidiary of Silver Lake Resources Ltd. The Hunky Dory prospect is located on granted mining leases M20/225, M20,245, M20/277 and the primary tenement holder is Silver Lake Resources Ltd. Purple Rain is located on M58/224 and the primary tenement holder is Silver Lake Resources Ltd. The Cue project tenements consist of 32 licences (Lena and Break of Day is on M21/106 and Hollandaire E20/699) as outlined in the Farm-In and Joint Venture Agreement. The tenements are subject to standard Native Title heritage agreements and state royalties. Third party royalties are present on some individual tenements.
	The security of the tenure held at the time of reporting along with any known impediments to obtaining a licence to operate in the area.	The tenements are in good standing and no known impediments exist.
Exploration done by other parties	Acknowledgment and appraisal of exploration by other parties.	Historical drilling, soil sampling and geophysical surveys have been undertaken in different areas on the tenements intermittently by multiple third parties over a period of more than 30 years. At Break of Day and Lena historical exploration and drilling has been undertaken by a number of companies and most recently by Silver Lake Resources Ltd in 2010-11.
Geology	Deposit type, geological setting and style of mineralisation.	Geology comprises typical Archaean Yilgarn greenstone belt lithologies and granitic intrusives. Two main styles of mineralisation are present, typical Yilgarn Archaean lode gold and volcanic massive sulphide (VMS) base metal and gold mineralisation within the Eelya Felsic Complex.

10

Drill hole	A summary of all information material to the	All relevant historical drill hole information has previously been reported
Information	understanding of the exploration results including a tabulation of the following information for all Material drill holes: easting and northing of the drill hole collar elevation or RL (Reduced Level – elevation above sea level in metres) of the drill hole collar dip and azimuth of the hole down hole length and interception depth hole length.	by SLR and MGV. All new drill holes completed and assayed by MGV are referenced in this release.
Data aggregation methods	In reporting Exploration Results, weighting averaging techniques, maximum and/or minimum grade truncations (e.g. cutting of high grades) and cut-off grades are usually Material and should be stated.	All significant new drill hole assay data are reported in this release. No cut-off has been applied to any sampling.
	Where aggregate intercepts incorporate short lengths of high grade results and longer lengths of low grade results, the procedure used for such aggregation should be stated and some typical examples of such aggregations should be shown in detail.	All significant new drill hole assay data are reported in this release. No cut-off has been applied to any sampling.
	The assumptions used for any reporting of metal equivalent values should be clearly stated.	No metal equivalent values have been reported.
Relationship between mineralisation widths and intercept lengths	These relationships are particularly important in the reporting of Exploration Results. If the geometry of the mineralisation with respect to the drill hole angle is known, its nature should be reported. If it is not known and only the down hole lengths are reported, there should be a clear statement to this effect (e.g. 'down hole length, true width not known').	All significant new drill hole assay data are reported in this release. True widths are not confirmed but all drilling is planned close to perpendicular to interpreted targets.
Diagrams	Appropriate maps and sections (with scales) and tabulations of intercepts should be included for any significant discovery being reported These should include, but not be limited to a plan view of drill hole collar locations and appropriate sectional views.	Diagrams referencing new data can be found in the body of this release. Some diagrams referencing historical data can also be found in the body of this report.
Balanced reporting	Where comprehensive reporting of all Exploration Results is not practicable, representative reporting of both low and high grades and/or widths should be practiced to avoid misleading reporting of Exploration Results.	All assays received from Musgrave's drilling are reported in this release.
Other substantive exploration data	Other exploration data, if meaningful and material, should be reported including (but not limited to): geological observations; geophysical survey results; geochemical survey results; bulk samples – size and method of treatment; metallurgical test results; bulk density, groundwater, geotechnical and rock characteristics; potential deleterious or contaminating substances.	All new meaningful data is reported in this release. All material results from geochemical and geophysical surveys and drilling related to these prospects has been reported or disclosed previously.
Further work	The nature and scale of planned further work (e.g. tests for lateral extensions or depth extensions or large-scale step-out drilling).	A range of exploration techniques will be considered to progress exploration including additional surface sampling and drilling.
	Diagrams clearly highlighting the areas of possible extensions, including the main geological interpretations and future drilling areas, provided this information is not commercially sensitive.	Refer to figures in the body of this announcement.

11/1-